



Мар Provided



Harmony Tract 91.1 ac. ± Madison County, FL

DISCLAIMER: PINPOINT SPATIAL STRATEGIES, INC. PROVIDES NO WARRANTIES OR GUARANTIES ON THE ACCURACY OF THE INFORMATION PROVIDED ON THIS MAP. THIS MAP IS AN APPROXIMATE REPRESENTATION OF THE ACTUAL OWNERSHIP AND ACREAGE AND

USDA NAIP 2013

Imagery:

SHOULD NOT BE VIEWED AS A SURVEY.

SCALE = 1:7,920

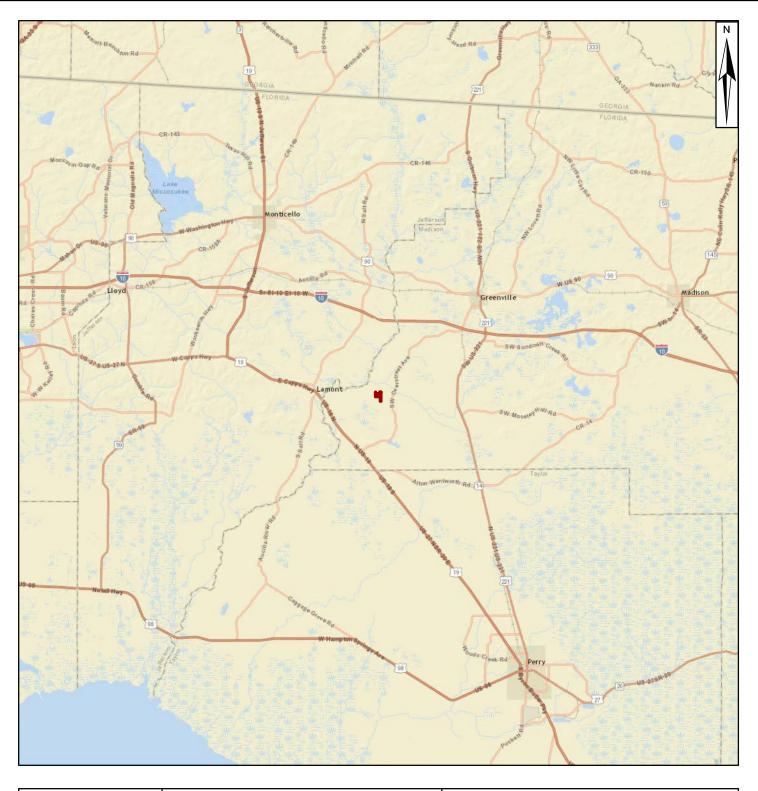
www. Southern Land Realty. com

Luke Murphy Cell: 850-597-4441

Luke@SouthernLandRealty.com

1 INCH = 660 FEET

9 / 2 / 15 Date Created:





Map Provided



Harmony Tract 91.1 ac. ± Madison County, FL

DISCLAIMER: PINPOINT SPATIAL STRATEGIES, INC. PROVIDES NO WARRANTIES OR GUARANTIES ON THE ACCURACY OF THE INFORMATION PROVIDED ON THIS MAP. THIS MAP IS AN APPROXIMATE REPRESENTATION OF THE ACTUAL OWNERSHIP AND ACREAGE AND SHOULD NOT BE VIEWED AS A SURVEY.

SHOULD NOT BE VIEWED AS A SURVEY.

Imagery:

USDA NAIP 2013

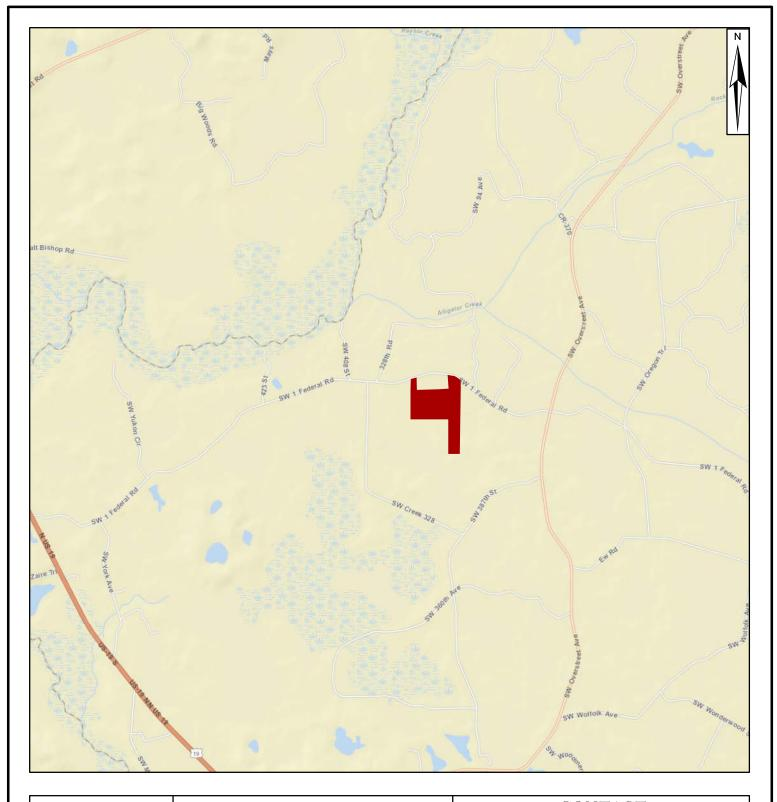
CONTACT: Luke Murphy Cell: 850-597-4441 Luke@SouthernLandRealty.com www.SouthernLandRealty.com



SCALE = 1:400,000

1 INCH = 6 MILE

Date Created: 9 / 2 / 15





Map Provided



Harmony Tract 91.1 ac. ± Madison County, FL

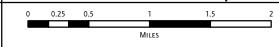
DISCLAIMER: PINPOINT SPATIAL STRATEGIES, INC. PROVIDES NO WARRANTIES OR GUARANTIES ON THE ACCURACY OF THE INFORMATION PROVIDED ON THIS MAP. THIS MAP IS AN APPROXIMATE REPRESENTATION OF THE ACTUAL OWNERSHIP AND ACREAGE AND SHOULD NOT BE VIEWED AS A SUDVEY.

REPRESENTATION OF THE ACTUAL OWNERSHIP AND ACREAGE AND SHOULD NOT BE VIEWED AS A SURVEY.

Imagery: USDA NAIP 2013

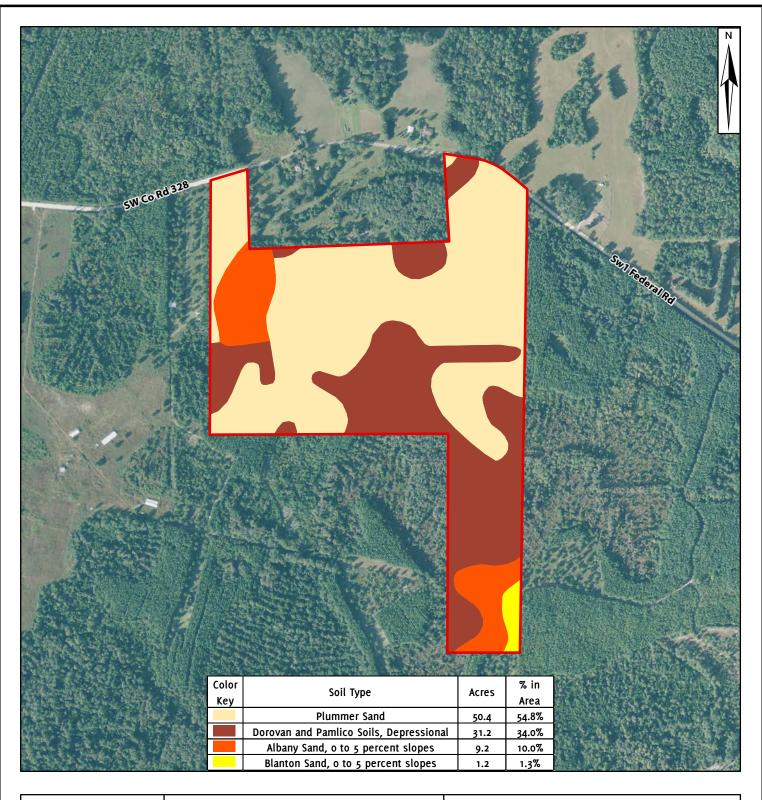
CONTACT : Luke Murphy Cell: 850-597-4441

Luke@SouthernLandRealty.com www.SouthernLandRealty.com



SCALE = 1:50,000 1 INCH = 1 MILE

Date Created: 9 / 2 / 15





Мар Provided



Harmony Tract 91.1 ac. ± Madison County, FL

DISCLAIMER: PINPOINT SPATIAL STRATEGIES, INC. PROVIDES NO WARRANTIES OR GUARANTIES ON THE ACCURACY OF THE INFORMATION PROVIDED ON THIS MAP. THIS MAP IS AN APPROXIMATE REPRESENTATION OF THE ACTUAL OWNERSHIP AND ACREAGE AND SHOULD NOT BE VIEWED AS A SURVEY.

USDA NAIP 2013

Imagery:

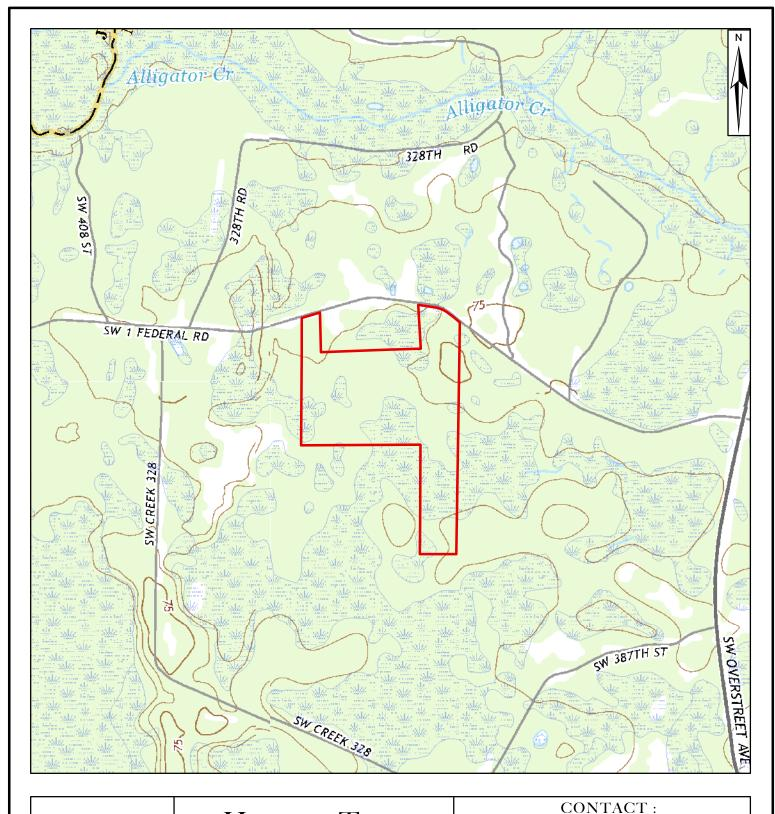
CONTACT: Luke Murphy Cell: 850-597-4441 Luke@SouthernLandRealty.comwww.SouthernLandRealty.com



SCALE = 1:7,920 1 INCH = 660 FEET

9 / 2 / 15

Date Created:





Мар Provided



Harmony Tract 91.1 ac. ± Madison County, FL

DISCLAIMER: PINPOINT SPATIAL STRATEGIES, INC. PROVIDES NO WARRANTIES OR GUARANTIES ON THE ACCURACY OF THE INFORMATION PROVIDED ON THIS MAP. THIS MAP IS AN APPROXIMATE REPRESENTATION OF THE ACTUAL OWNERSHIP AND ACREAGE AND SHOULD NOT BE VIEWED AS A SURVEY.

Imagery: USGS US Topo 2015 w/ National Wetland Inventory

Luke Murphy Cell: 850-597-4441

Luke@SouthernLandRealty.comwww. Southern Land Realty. com

SCALE = 1:15,840

1 INCH = 1,320 FEET

Date Created:

9 / 2 / 15