

700 6th Ave., DeWitt, IA 52742

Phone: 563-659-8185 Fax: 563-659-8189

www.totalrealtyco.com



We are pleased to present: 48.74 acres MOL

TOTAL ACRES:	48.74		F.S.A. Information:		
PRICE:	\$238,826.00	Farmland:	48.74	Corn Base:	
Price Per Acre:	\$4,900.00	Crop Acres:	20	Corn Yield:	
Owner:	Engler	CRP Acres:	20	Soybean Base:	
Operator:	Engler	Wheat Base:	_	Soybean Yield:	
County & State:	Jones Co., IA	Wheat Yield:			

Approximate Breakdown of Acres:

Total Acres:	48.74
Tillable Acres:	
CRP Acres:	20
Farmstead:	3
Roads:	6
Waterways:	8.5
Timber:	11.24
Pasture:	

To Contact Listing Agent:

Doug Yegge: 563-320-9900

Legal Description:

10 miles South of Cascade

At closing

Natural

55.1

TBD

2012/2013

Level to Rolling

Location:

Possession Date:

Drainage Info:

Average CSR:

Taxable Acres:
Net RE Taxes:

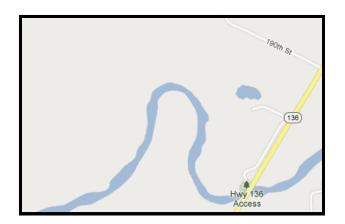
Taxes payable in:

Topography:

Part of the North 1/2 of Section 6, all located West of Highway 136, Township 85 North, Range 1 West of the 5th P.M. See attached survey and full legal description to come from abstract.

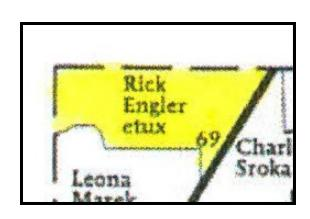
Comments & Building Information:

Located on a hard surface road. Contains about 1/2 mile Maquoketa River Frontage. 2.5 acre pond with fish. 40 x 80 pole building located on the property.



Lease/CRP Information:

6.6 acres in CRP until 2026 paying \$1,419 per year and 13.4 acres in CRP until 2017 paying \$1,799 per year. Please see attached CRP contracts.





700 6th Ave., DeWitt, IA 52742 Phone: 563-659-8185 Fax: 563-659-8189 www.totalrealtyco.com

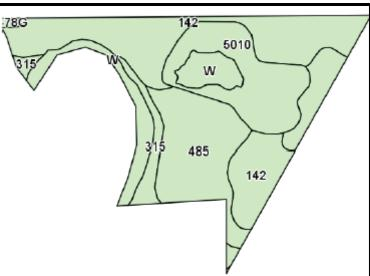


Your Farmland Specialist!



We are pleased to present: 78 acres MOL





				-	
Code	Soil Description	Acres	Percent	Non-Irr	CSR2**
			of field	Class	
142	Chaseburg silt loam, 0 to 2 percent slopes	18.2	37.5%	llw	70
485	Spillville loam, 0 to 2 percent slopes	12.8	26.4%	llw	86
5010	Pits, sand and gravel	9.2	18.9%		0
W	Water	5.6	11.5%		0
315	Perks-Chaseburg complex, 0 to 2 percent slopes	2.6	5.3%	llw	29
478G	Nordness-Rock outcrop complex, 18 to 60 percent slopes	0.3	0.5%	VIIs	5
Weighted Average					50.5

[&]quot;These values could be either CSR or CSR2 until updates are completed by October 1, 2012. To confirm value status, run a CSR map and compare values. If they are identical to the CSR2 map, the map reflects CSR values, if they are different, the map reflects CSR2 values

Contact: Doug Yegge 563-320-9900