202.14 ACRES PRINCE GEORGE COUNTY, VIRGINIA

ASKING PRICE - \$329,000



REPRESENTED BY:

WILLIAM G. GRANT ALC, VLS

(804) 754-3476

JEFFREY S. HUFF ALC, FORESTER

(804) 750-1207

TABLE OF CONTENTS

- I. PROPERTY DESCRIPTION
- II. PHOTOS
- III. TAX MAP
- IV. AERIAL PHOTOGRAPH
- V. TOPOGRAPHIC MAP
- VI. LOCATION MAP
- VII. FLYER

PROPERTY DESCRIPTION

The subject property is shown on Prince George County Tax Map records as parcel number 620(03)00-00C-0. According to the tax records the property contains 202.14 acres. The deed is recorded in Deed Book 485 on Page 189. A review of the Prince George County Tax Records indicates the following:

<u>Tax Map Number</u> <u>Acreage</u> 620(03)00-00C-0 202.14

The subject property is currently zoned Agricultural. State Route 292 dead ends into the property just east of the north-bound exit ramp to I-95 at Carson, VA (Exit #37). There is approximately 3,700' of frontage along I-95.

The property is a woodland tract with 3-4 year old Loblolly pine which has had a release spraying.

PHOTOS





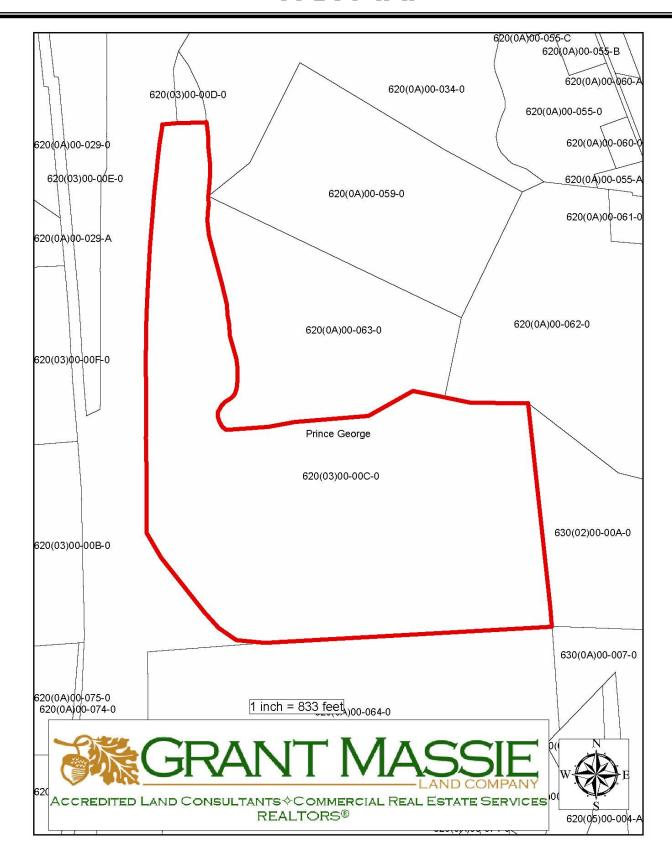




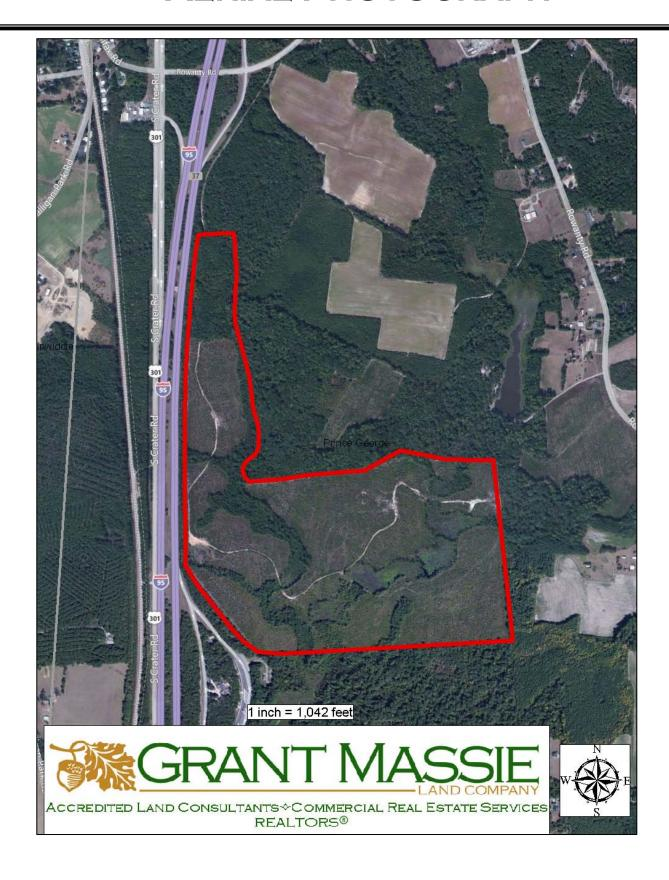




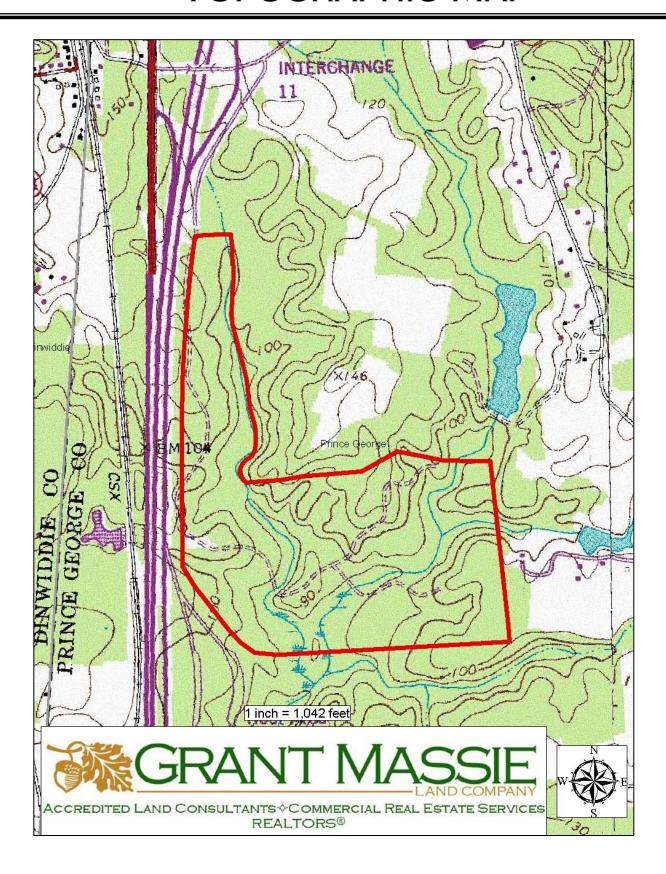
TAX MAP



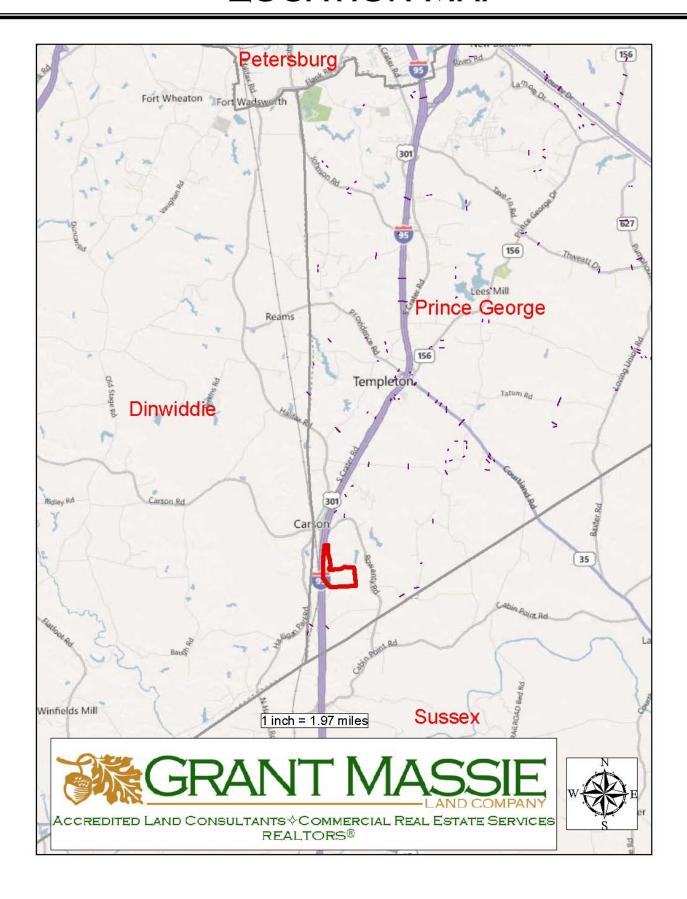
AERIAL PHOTOGRAPH



TOPOGRAPHIC MAP



LOCATION MAP



WOODLAND TRACT FOR SALE 202.14 ACRES - PRINCE GEORGE COUNTY



FOR 24 HOUR RECORDED INFORMATION
CALL LANDLINE
1-888-471-LAND #2175
OR VISIT OUR WEBSITE
WWW.GRANTMASSIE.COM

PROPERTY INFORMATION:

*WOODED WITH 3-4 YR OLD PINE PLAN-TATION WHICH HAS HAD A RELEASE SPRAYING *LOCATED JUST OFF THE CARSON EXIT TO I-95 *GREAT FOR HUNTING AND TIMBER-LAND INVESTMENT

*PRICED TO SELL—\$329,000



REPRESENTED BY:

BILL GRANT ALC, VLS 804-754-3476 WGrant@GrantMassie.com JEFFREY HUFF ALC, FORESTER 804-750-1207 JHuff@GrantMassie.com



ACCREDITED LAND CONSULTANTS COMMERCIAL REAL ESTATE SERVICES REALTORS®

EXPERTISE—CONSULTATION—RESULTS

1403 PEMBERTON ROAD, SUITE 106—RICHMOND, VA 23238

804-750-1200—TOLL FREE: 1-800-665-LAND ALL INFORMATION DEEMED RELIABLE BUT NOT GUARANTEED.