

Satellite close up

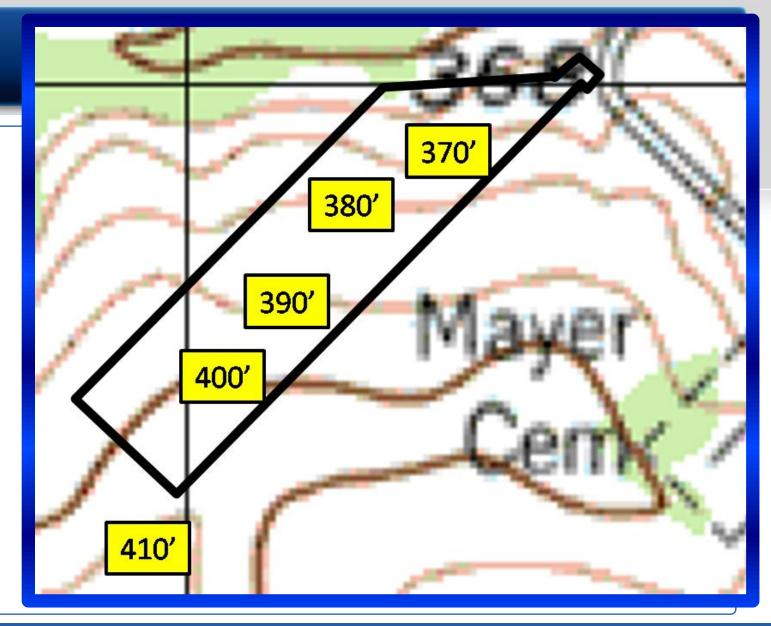






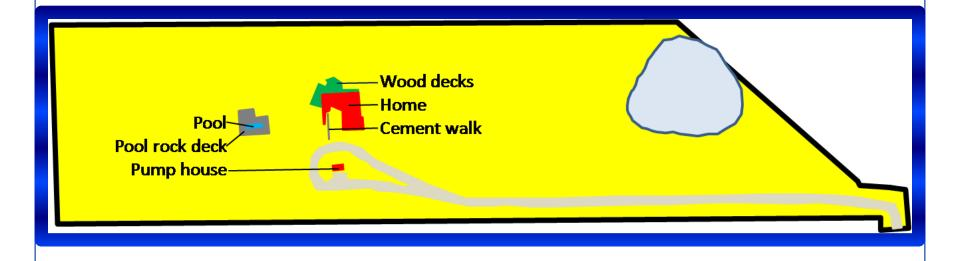


Elevation highlights



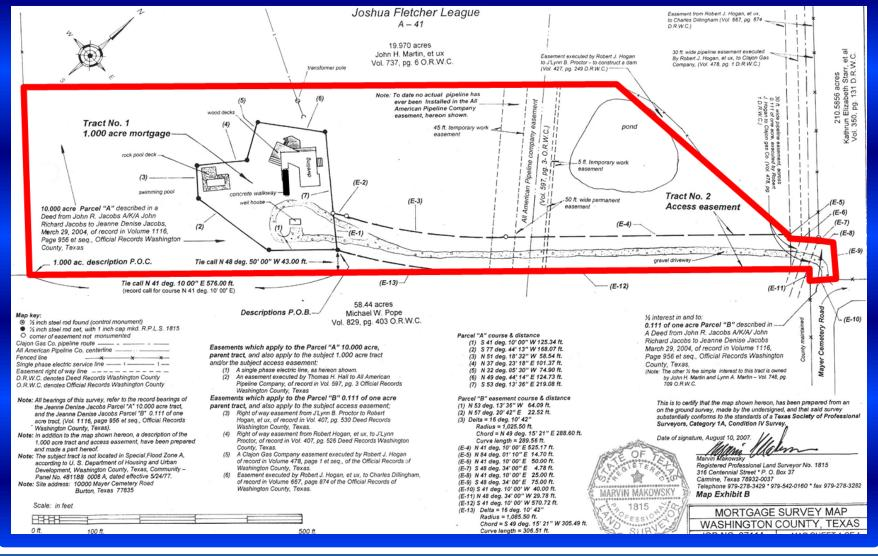


Survey enhanced with improvements





Survey





Satellite ½mile radius



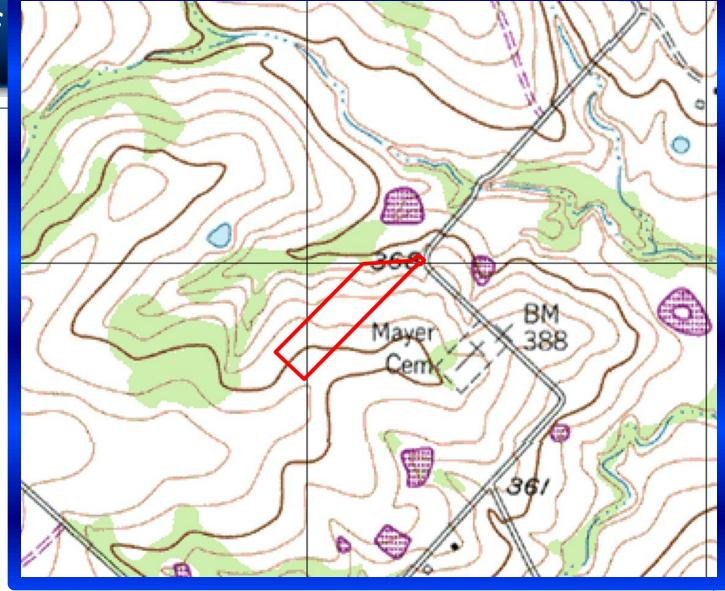


Satellite 1mile radius



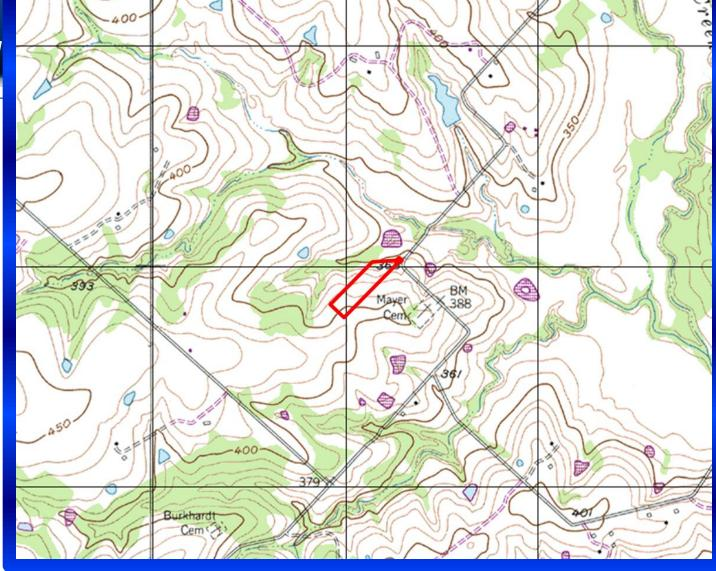


Topographic focused





Topographic general area





Satellite enhanced





Bird's eye view



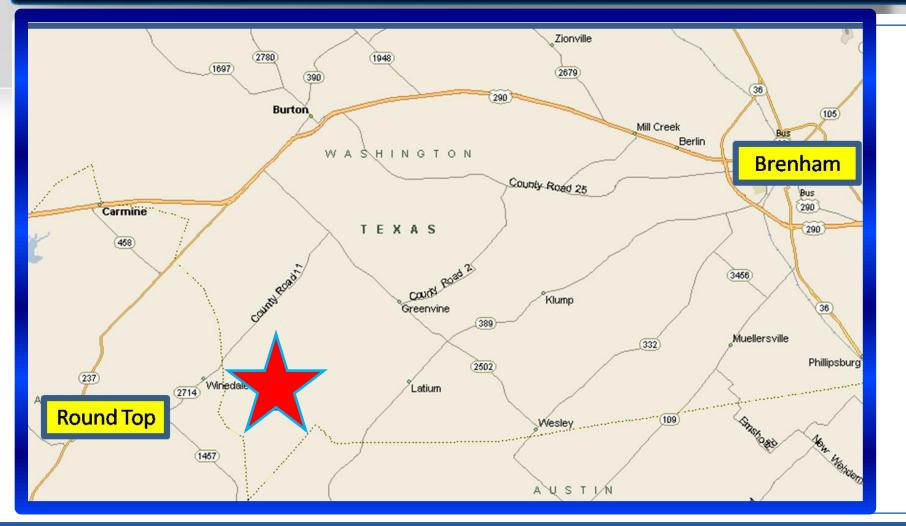


1, 3 & 5-mile radial map

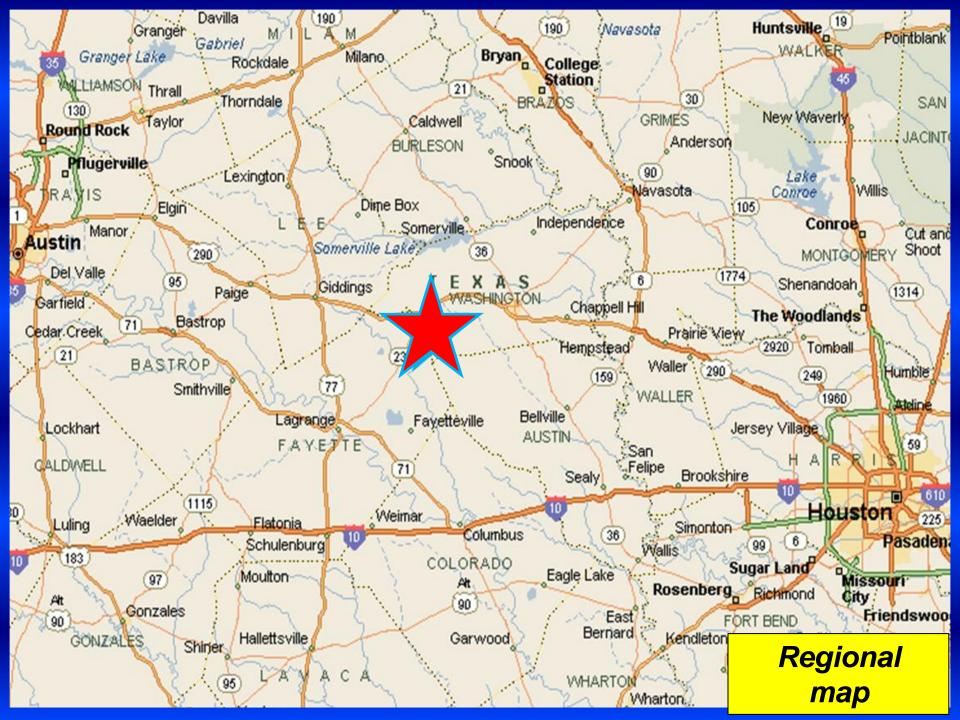


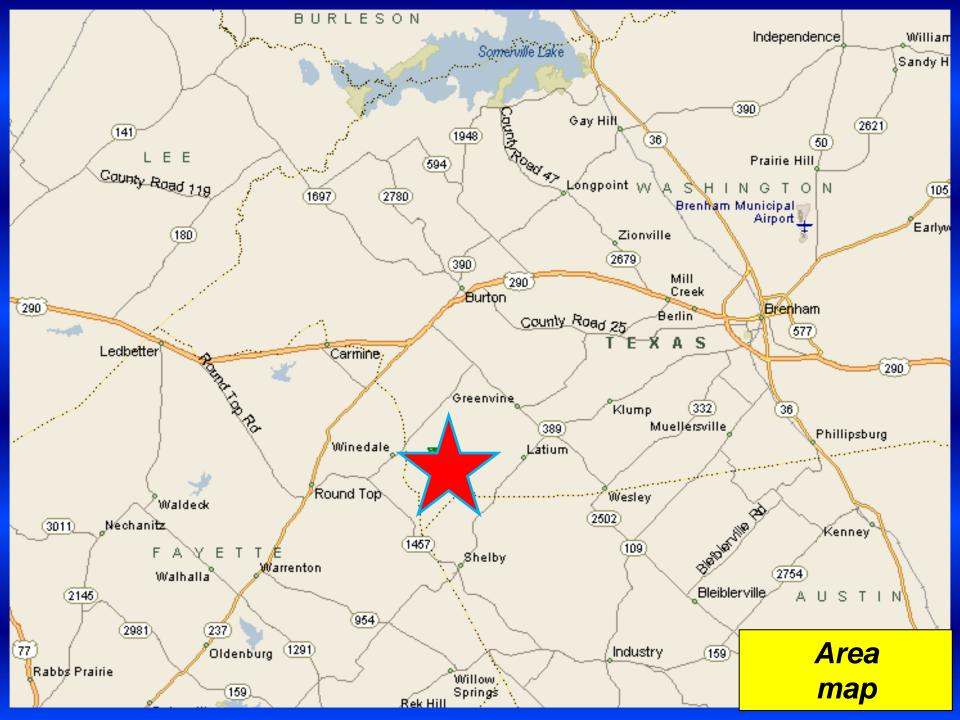


Proximity to Round Top and Brenham









US, Texas and County





QR code





