

127 N. Westover Blvd. Albany, Georgia 31707 229-639-4973 Fax 229-439-9003 Cell 229-869-1111 www.matreforestry.com

August 2, 2010

Introducing the The +-140 Acre Pittman Farm in Desirable Calhoun County, Georgia Prime Hunting/Agriculture Income/Timber Value Appreciation Asking only \$1950 per Acre Additional Property Available

The +-140 acre Pittman Farm is located in beautiful Calhoun County, Georgia just southwest of Morgan and just southeast of Edison, about 32 miles west of Albany. Key attributes of the property are:

- +-70 acres of productive dry land fields that can be leased for +-\$3500 per year or possibly enrolled in the CRP longleaf program.
- +-60 acres of pine/hardwood mixed woods that provides thick wildlife cover, a good mix of habitat, and annual increase in timber value
- A beautiful +-8 acre wet weather pond fed by Hood Branch, a tributary to the famed Pachitla Creek that is just +-2.25 miles east of the property. Hood Branch is a very active deer corridor which funnels deer right through the Pittman Farm, and holds ducks galore!
- A pretty +-0.4 acre fish pond
- Several large adjoining landowners including a +-2065 acre farm to the east, +-444 acre farm to the north, and a +-138 timber tract to the south.
- +-2300' of good road frontage on the well maintained graded County Road 83, road just 1320' south of the paved County Road 146.
- Enjoy great hunting, or lease the hunting rights for +-\$2000 per year
- Additional land available (call for details)

For a tour of this great Calhoun County, Georgia land opportunity, contact the listing agent Mike Matre.

Mike Matre, R.F.

President, Matre Forestry Consulting, Inc.

Georgia Registered Forester #2486 Georgia Licensed Realtor #297046

(Real Estate Brokerage: Needmore Properties

www.needmoreproperties.com)
Office 229-639-4973 or 229-439-1837
Fax 229-439-9003 *Cell 229-869-1111

mike@matreforestry.com

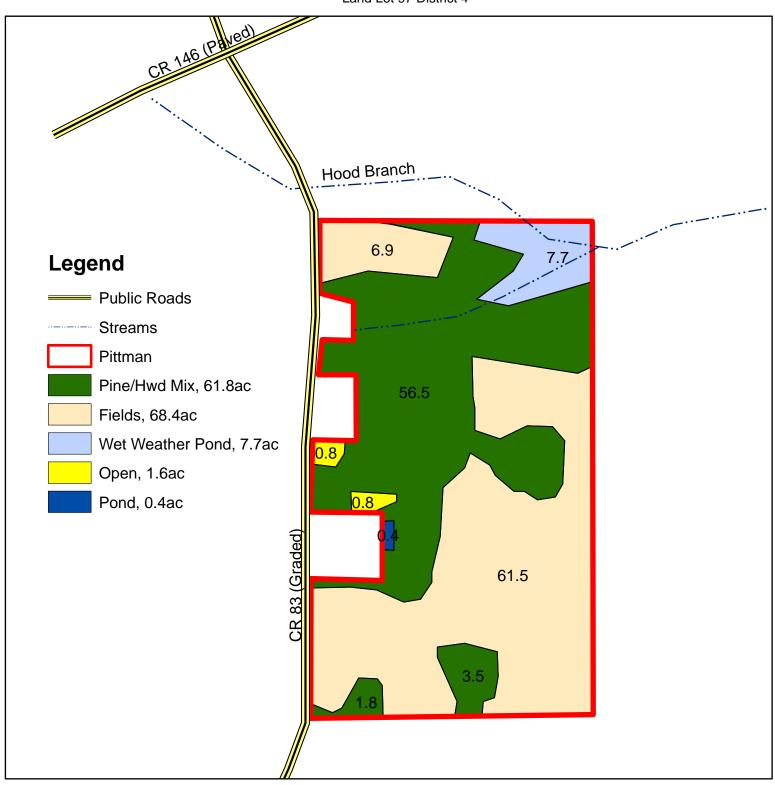
Matre Forestry Consulting, Inc. of Albany, Georgia is a full service forestry consulting company established in 1999. Our services include Timber Sales, Real Estate Sales & Acquisition, Complete Timber and Land Management, Timber Cruising, Appraisals, Timber Marking, Prescribed Burning, Reforestation, GPS/GIS Computerized Mapping, Large Forest Inventories, Investment Analysis, Contract Forestry Services, Wildlife Habitat Improvement, Hunting Plantation Development, Hunting Lease Administration, Woodland Security

Pittman Tract - Land Use Map

Calhoun County, GA +-140 Acres

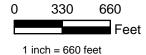


County Map# 56 Parcel 7 Land Lot 97 District 4



Mapped on: 8/2/2010 Mapped by: Mike Matre Mapped in: ArcMap NAD 83 UTM Zone 16 N

Disclaimer: The map is believed to be a reliable representation of the property, however, the map acreage and other information are not guaranteed.





www.matreforestry.com (229) 639-4973

Pittman Tract - Land Use Map

Calhoun County, GA +-140 Acres



Legend

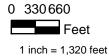


County Map# 56 Parcel 7 Land Lot 97 District 4



Mapped on: 8/2/2010 Mapped by: Mike Matre Mapped in: ArcMap NAD 83 UTM Zone 16 N

Disclaimer: The map is believed to be a reliable representation of the property, however, the map acreage and other information are not guaranteed.





Pittman Tract - Location

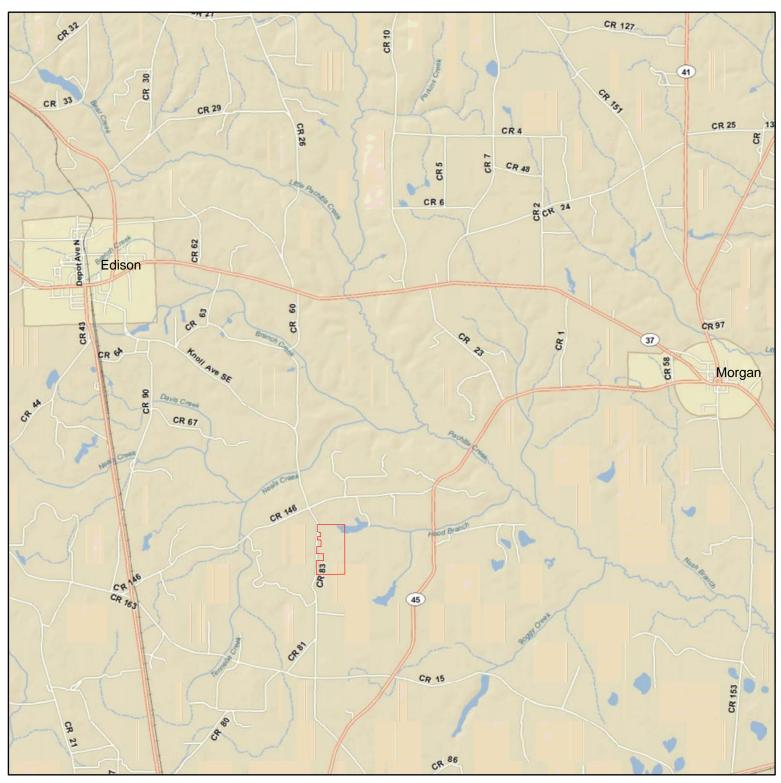
Calhoun County, GA +-140 Acres



Legend



County Map# 56 Parcel 7
Land Lot 97 District 4



Mapped on: 8/2/2010 Mapped by: Mike Matre Mapped in: ArcMap NAD 83 UTM Zone 16 N

Disclaimer: The map is believed to be a reliable representation of the property, however, the map acreage and other information are not guaranteed.



