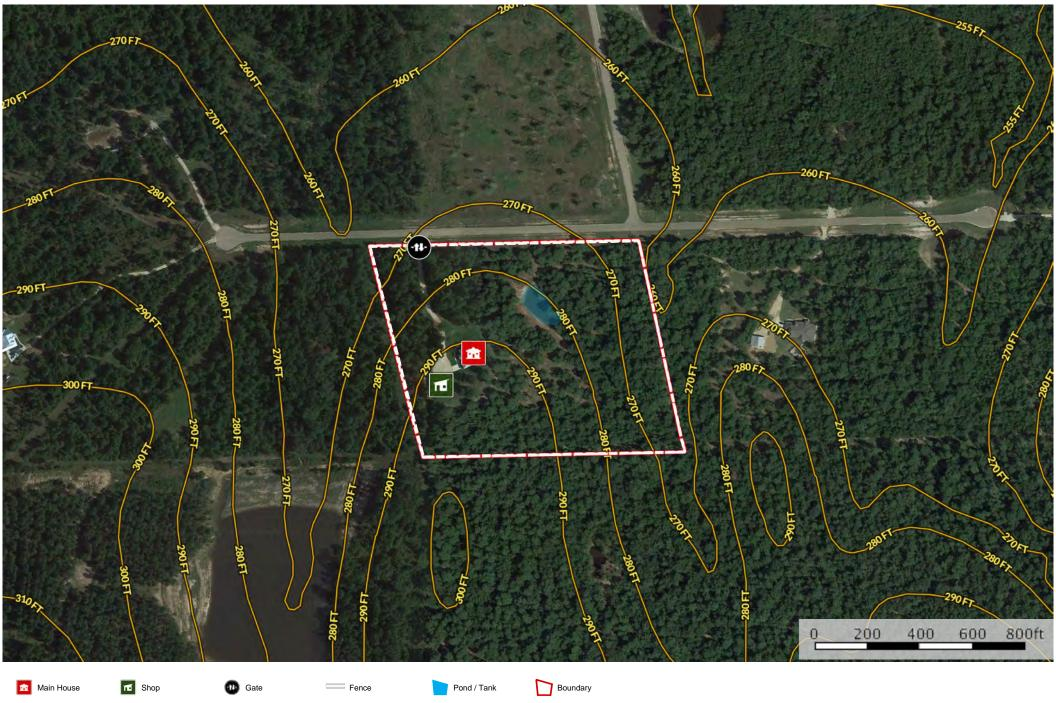


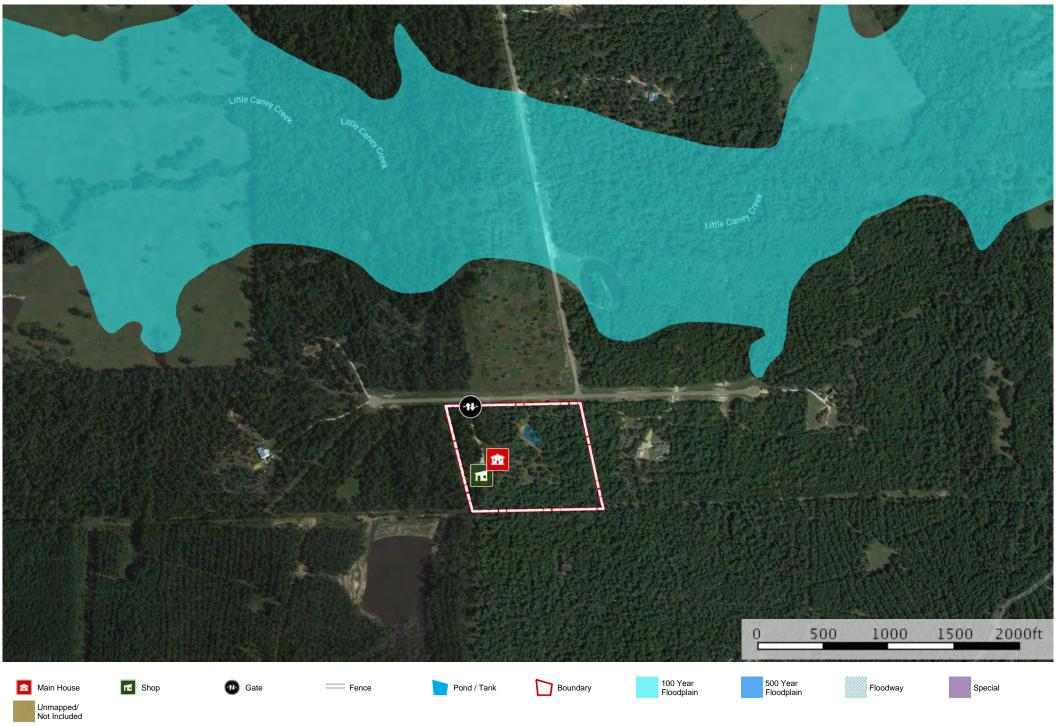
Grimes County, Texas, 13.988 AC +/-



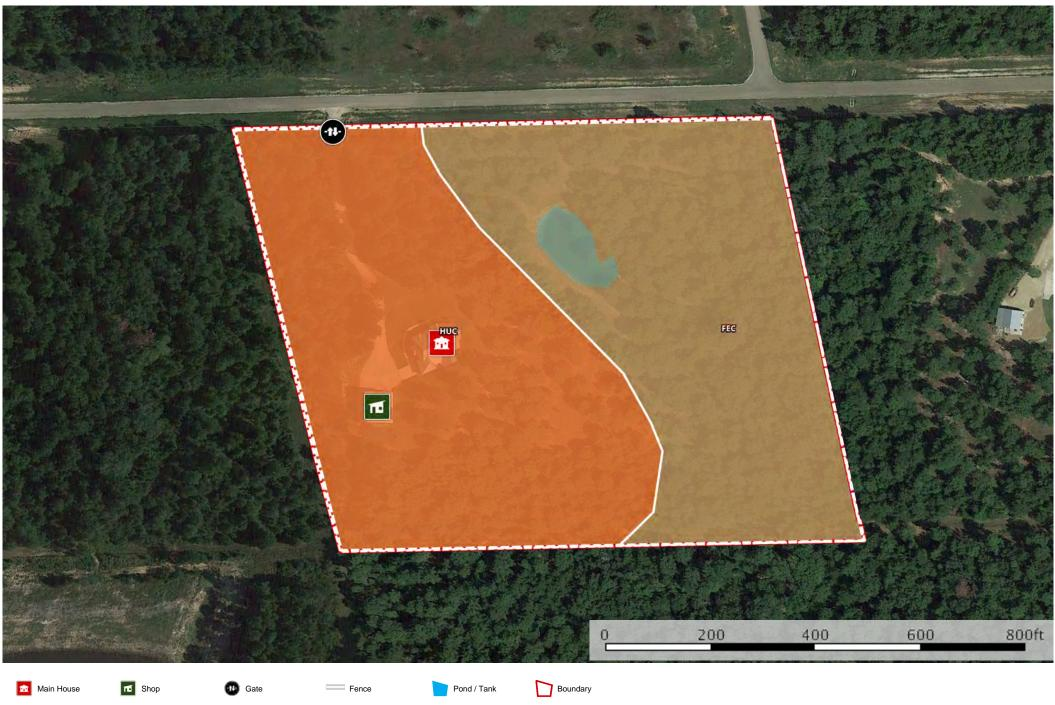


Grimes County, Texas, 13.988 AC +/-









## | Boundary 14.0 ac

SOIL CODE	SOIL DESCRIPTION	ACRES	%	CAP
FeC	Fetzer loamy fine sand, 1 to 5 percent slopes	6.7	47.66	3e
HuC	Huntsburg loamy fine sand, 1 to 5 percent slopes	7.4	52.34	4e
TOTALS		14.0	100%	3.52



## **Grazing Cultivation**

- (c) climatic limitations (e) susceptibility to erosion
- (s) soil limitations within the rooting zone (w) excess of water