

-123°16'

-123°15'40"

0.21

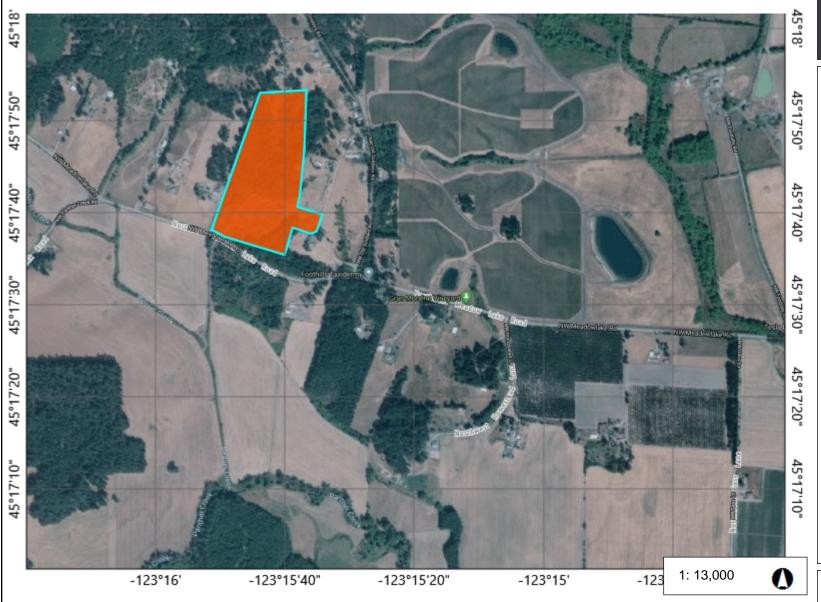
0.4

0.4 Miles

-123°15'20"

-123°15'

-123°14'40"



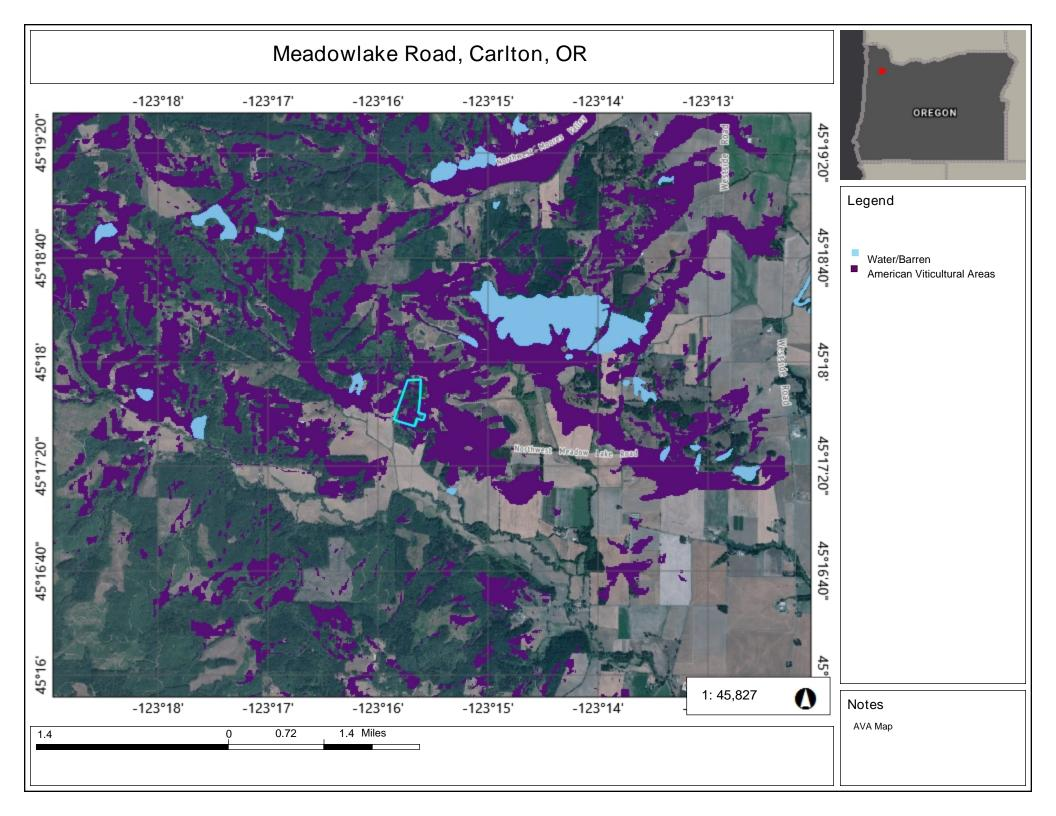


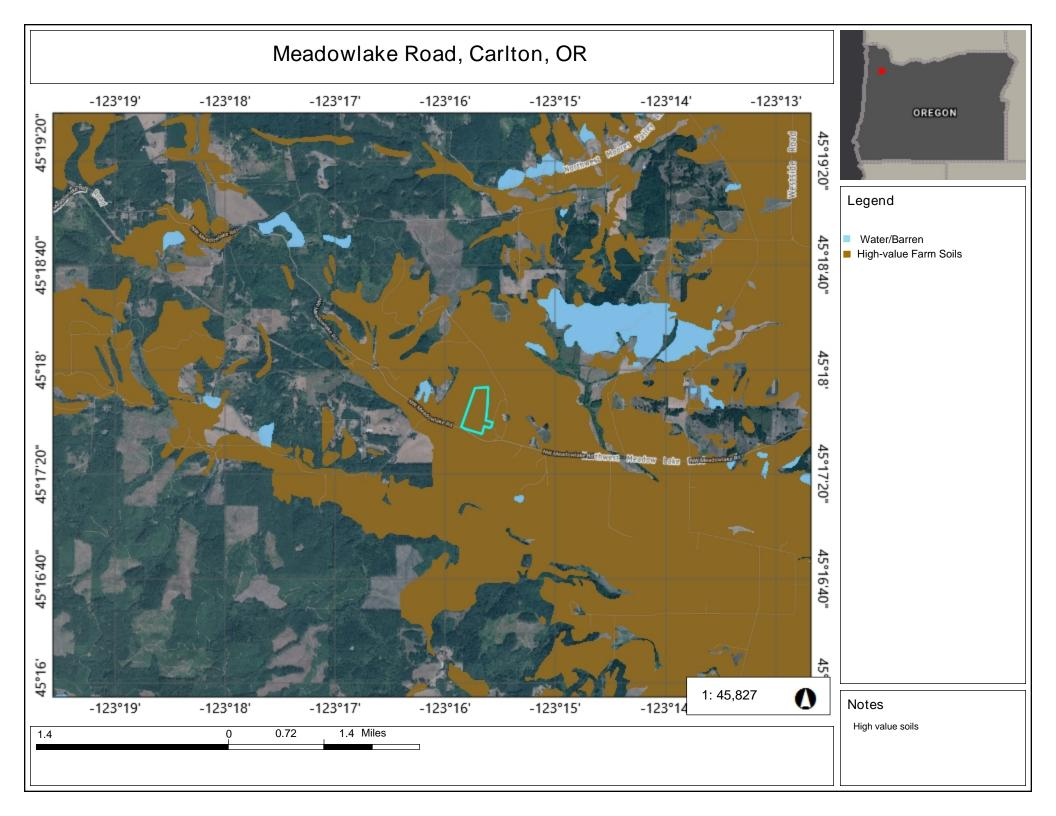
30 acres

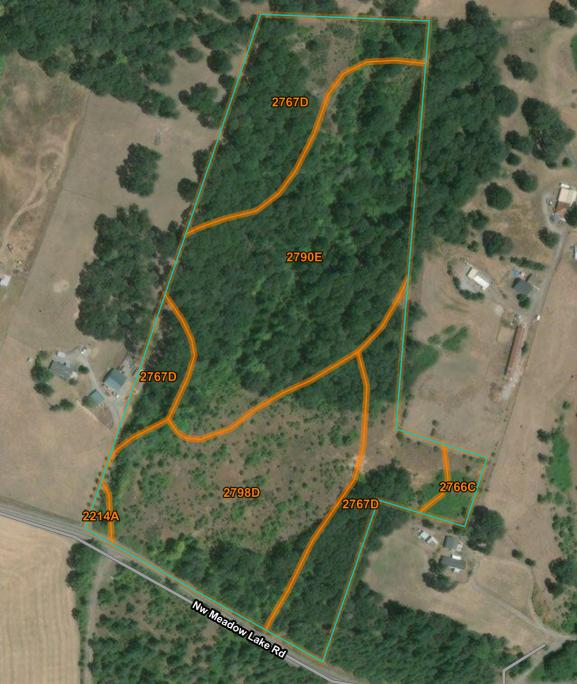
vineyard suitable

Carlton, OR

Meadowlake Road, Carlton, OR -123°17' -123°16'30" -123°16' -123°14'30" -123°14' -123°15'30" -123°15' OREGON Carlton Hill Wine Gran Moraine 45°18'40" 45°18'40" Company Vineyard 45°18'20" 45°18'20" 45°18' 45°17'40" 45°17'40" 45°17'20" 45°17'20" 45 1: 22,913 0 -123°17' -123°16'30" -123°16' -123°15'30" -123°15' -123°14'30' 0.7 0.36 0.7 Miles







Map Unit Symbol	Map Unit Name	Acres in AOI	Percent of AOI
2214A	Chehalem silty clay loam, sedimentary, 0 to 3 percent slopes	0.2	0.6%
2766C	Goodin silty clay loam, 2 to 12 percent slopes	0.6	1.8%
2767D	Goodin-Melbourne complex, 12 to 20 percent slopes	9.9	31.7%
2790E	Melbourne-Goodin silty clay loams, 20 to 30 percent slopes	11.9	37.9%
2798D	Witham silty clay loam, hummocky, 2 to 25 percent slopes	8.8	27.9%
Totals for Area of Interest		31.3	100.0%

