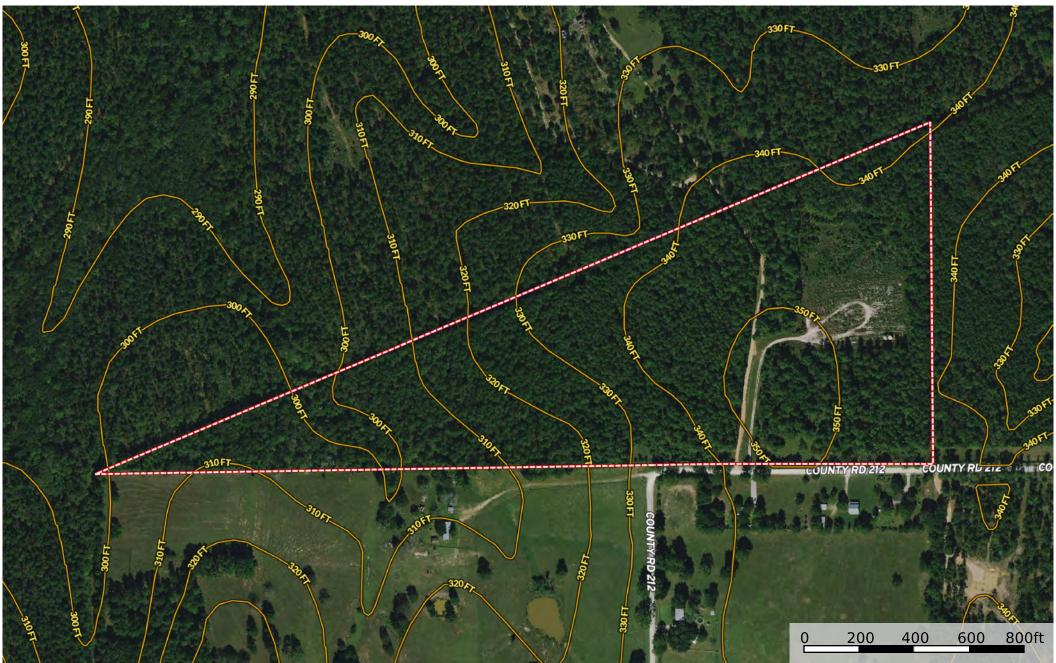


D Boundary



**41.07 Acres County Rd 212** Grimes County, Texas, 41.07 AC +/-



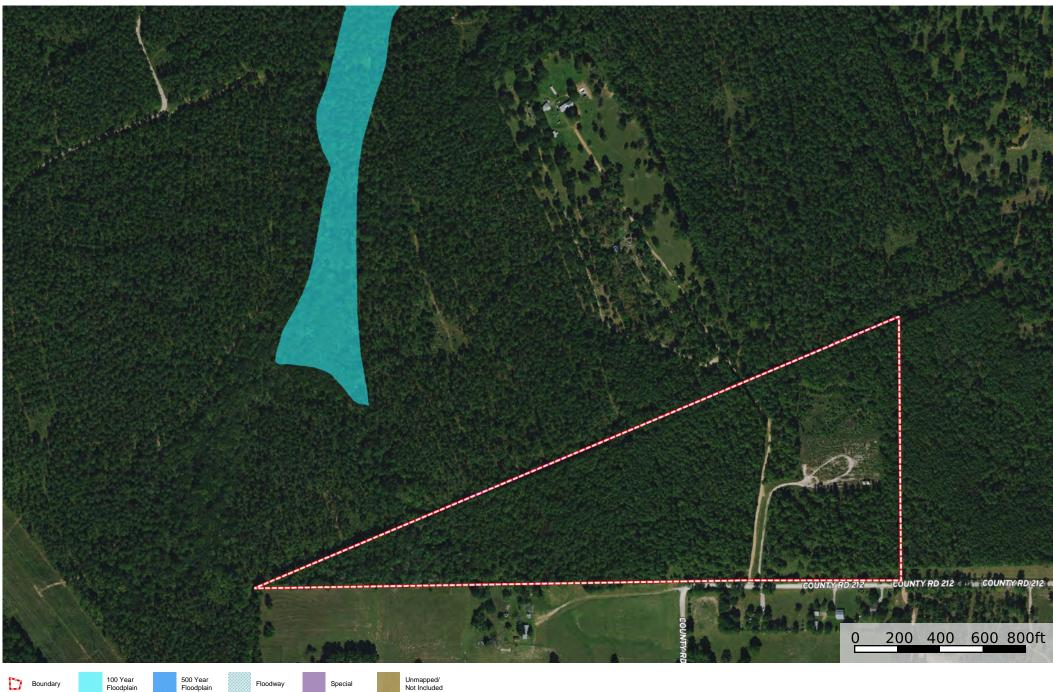


D Boundary



**41.07 Acres County Rd 212** Grimes County, Texas, 41.07 AC +/-



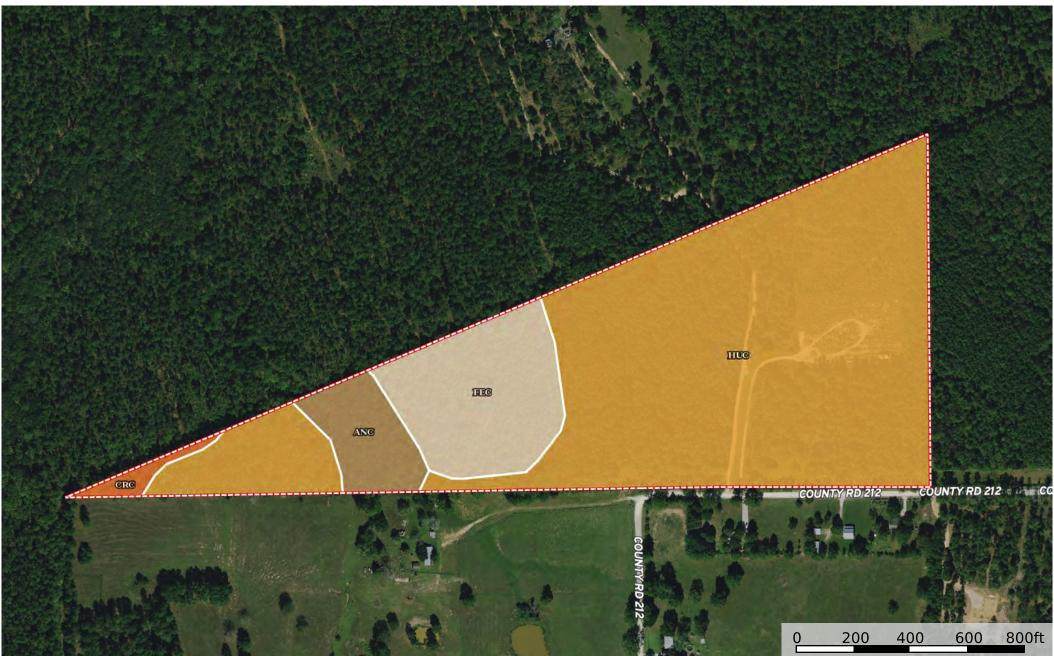


Brazos Land CompanyP: (936)873-4000www.brazoslandco.com116 S Main St. Anderson, TX 77830



The information contained herein was obtained from sources deemed to be reliable. MapRight Services makes no warranties or guarantees as to the completeness or accuracy thereof.





D Boundary



## |D Boundary 42.77 ac

SOIL CODE	SOIL DESCRIPTION	ACRES	%	CPI	NCCPI	CAP
HuC	Huntsburg loamy fine sand, 1 to 5 percent slopes	32.98	77.11	0	41	4e
FeC	Fetzer loamy fine sand, 1 to 5 percent slopes	6.51	15.22	0	51	3e
AnC	Annona fine sandy loam, 1 to 5 percent slopes	2.68	6.27	0	55	4e
CrC	Crockett fine sandy loam, 1 to 5 percent slopes	0.6	1.4	0	36	4e
TOTALS		42.77( *)	100%	-	43.33	3.85

(\*) Total acres may differ in the second decimal compared to the sum of each acreage soil. This is due to a round error because we only show the acres of each soil with two decimal.

## **Capability Legend**

Increased Limitations and Hazards

Decreased Adaptability and Freedom of Choice Users

Land, Capability									
	1	2	3	4	5	6	7	8	
'Wild Life'									
Forestry									
Limited									
Moderate									
Intense			+						
Limited									
Moderate									
Intense									
Very Intense									

## **Grazing Cultivation**

- (c) climatic limitations (e) susceptibility to erosion
- (s) soil limitations within the rooting zone (w) excess of water