

Farm 1903 Tract 230

2022 Program Year

Map Created November 05, 2021

### **Common Land Unit**

Cropland

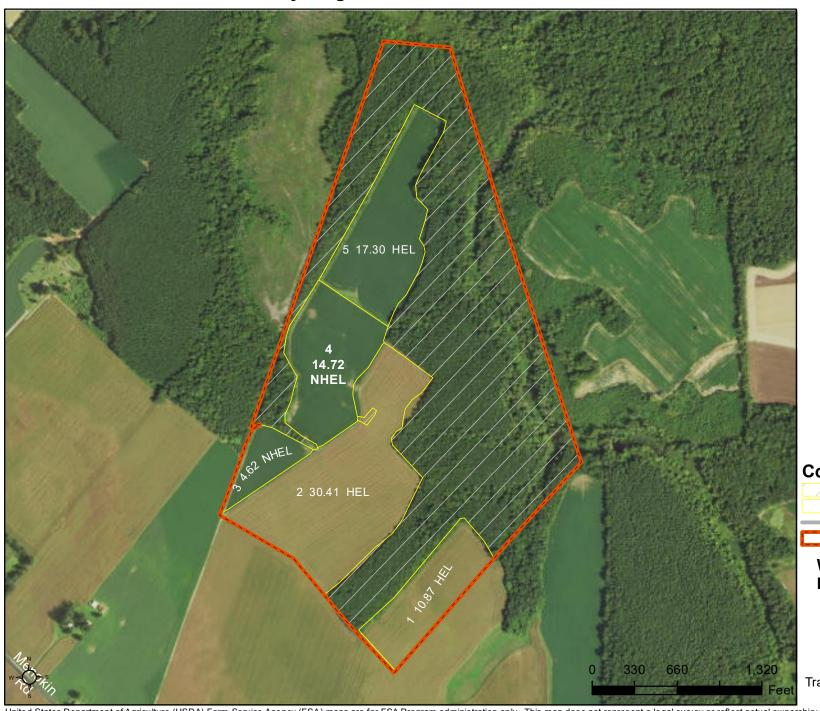
rcl\_l\_va159

Tract Boundary

# Wetland Determination Identifiers

- Restricted Use
- ▼ Limited Restrictions
- Exempt from Conservation Compliance Provisions

Tract Cropland Total: 10.79 acres



Farm 1903 Tract 355

2022 Program Year

Map Created November 05, 2021

### **Common Land Unit**

Non-Cropland Cropland

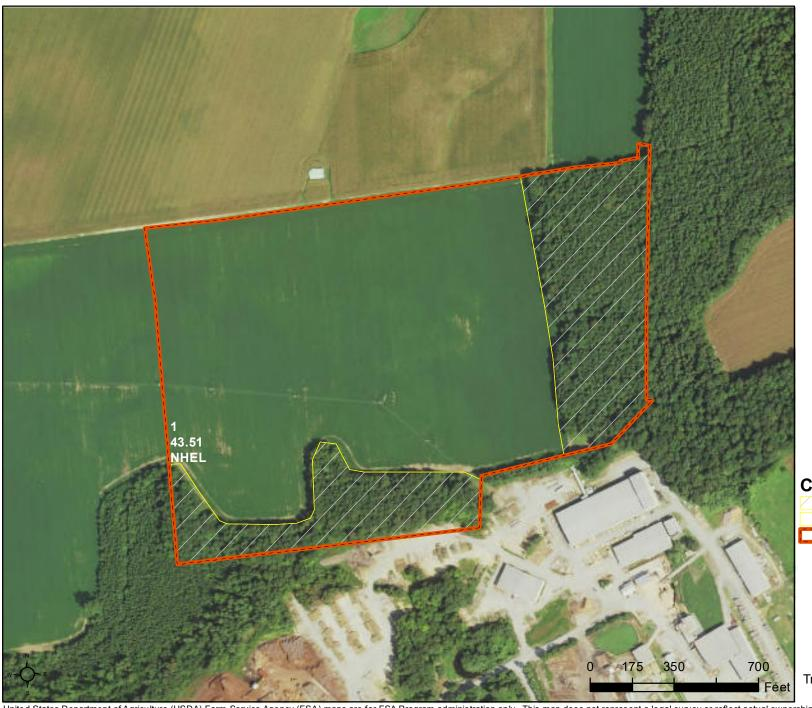
rcl\_l\_va159

Tract Boundary

# Wetland Determination Identifiers

- Restricted Use
- ▼ Limited Restrictions
- Exempt from Conservation Compliance Provisions

Tract Cropland Total: 77.92 acres



Farm 1903 **Tract 583** 

2022 Program Year

Map Created November 05, 2021

#### **Common Land Unit**

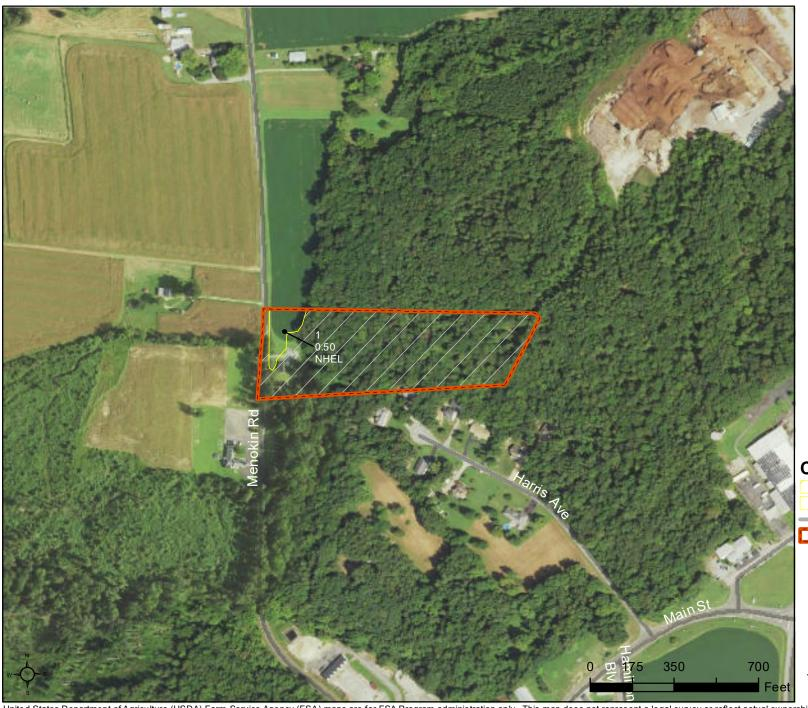
Non-Cropland Cropland

Tract Boundary

#### **Wetland Determination Identifiers**

- Restricted Use
- ▼ Limited Restrictions
- **Exempt from Conservation** Compliance Provisions

Tract Cropland Total: 43.51 acres



Farm 1903 Tract 3040

2022 Program Year

Map Created November 05, 2021

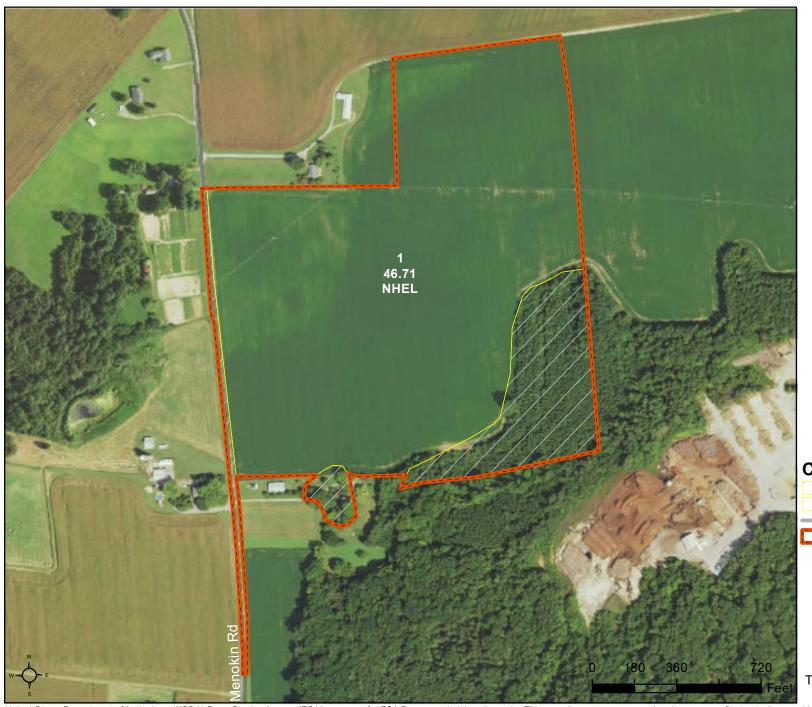
### **Common Land Unit**

- Non-Cropland Cropland
  - rcl\_l\_va159
  - Tract Boundary

# Wetland Determination Identifiers

- Restricted Use
- ▼ Limited Restrictions
- Exempt from Conservation Compliance Provisions

Tract Cropland Total: 0.50 acres



Farm 1903 Tract 3181

2022 Program Year

Map Created November 05, 2021

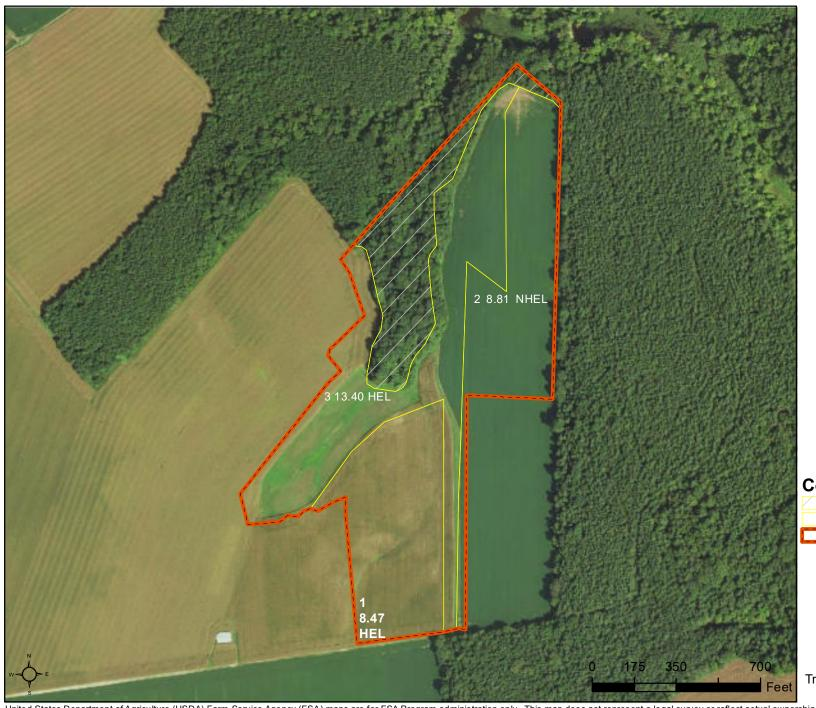
### **Common Land Unit**

- Non-Cropland Cropland
- rcl I va159
- Tract Boundary

# Wetland Determination Identifiers

- Restricted Use
- ▼ Limited Restrictions
- Exempt from Conservation Compliance Provisions

Tract Cropland Total: 46.71 acres



Farm 1903 Tract 3203

2022 Program Year

Map Created November 05, 2021

#### **Common Land Unit**

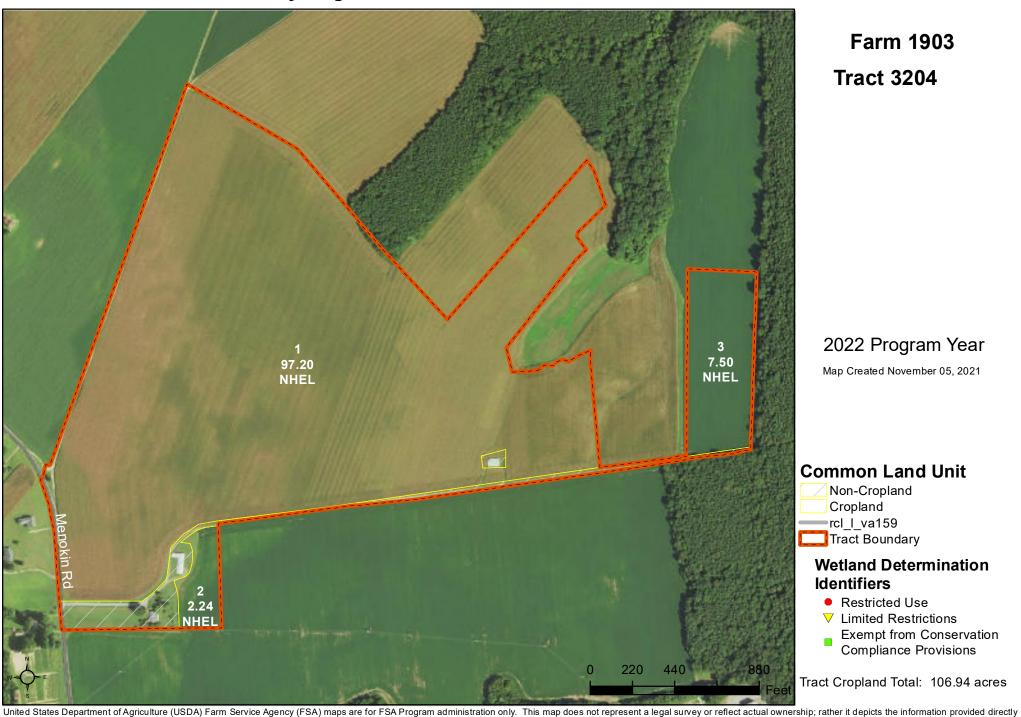
Non-Cropland Cropland

Tract Boundary

# Wetland Determination Identifiers

- Restricted Use
- ▼ Limited Restrictions
- Exempt from Conservation Compliance Provisions

Tract Cropland Total: 30.68 acres



Farm 1903 **Tract 3204** 

2022 Program Year

Map Created November 05, 2021

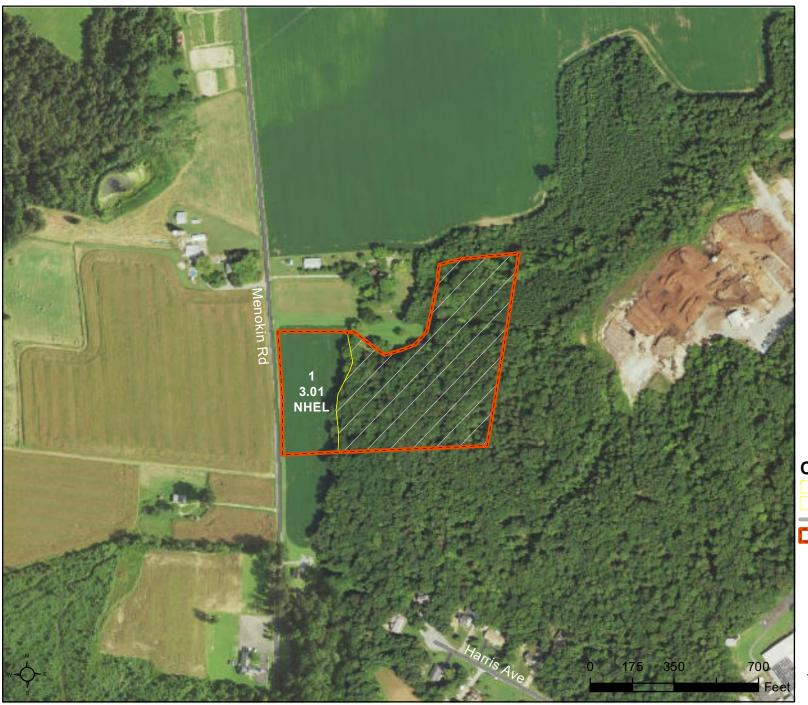
### **Common Land Unit**

- Non-Cropland Cropland
  - rcl I va159
  - Tract Boundary
  - **Wetland Determination** Identifiers
    - Restricted Use
  - ▼ Limited Restrictions
  - **Exempt from Conservation** Compliance Provisions

Tract Cropland Total: 106.94 acres

from the producer and/or National Agricultural Imagery Program (NAIP) imagery. The producer accepts the data 'as is' and assumes all risks associated with its use. USDA-FSA assumes no responsibility for actual or consequential damage incurred as a result of any user's reliance on this data outside FSA Programs. Wetland identifiers do not represent the size, shape, or specific determination of the area. Refer to your original determination (CPA-026 and attached maps) for exact boundaries and determinations or contact USDA Natural Resources Conservation Service (NRCS).





Farm 1903 Tract 3509

2022 Program Year

Map Created November 05, 2021

### **Common Land Unit**

- Non-Cropland Cropland
- rcl\_l\_va159
- Tract Boundary

# Wetland Determination Identifiers

- Restricted Use
- ▼ Limited Restrictions
- Exempt from Conservation Compliance Provisions

Tract Cropland Total: 3.01 acres