5732 BEAR LANE SE

TURNER, OR









AGENT INFORMATION



PAUL TERJESON PTERJY@KW.COM 503-999-6777

Paul Terjeson is the Principal Broker/Owner of Oregon Farm Brokers, the Willamette Valleys leading Farm, Ranch, and Land experts. For over 25 years, Paul and his team have been representing Sellers and Buyers and are experts in the purchase or sale of: High Value Farm Ground, Ranch Land, Development Property, Luxury, Small and Large Acreage, Residential, and Multifamily. Oregon Farm Brokers diverse background includes 5th generation farmer, nursery and dairy manager, land developers, and economist. Paul and his team have the combination of skills, experience, and service to understand the layers of complexity and fluency with local zoning, water rights, soils, and construction standards in Oregon. We are here to assist you in building your Real Estate Portfolio. Paul brings a high degree of professionalism to help you sell your property for the highest possible value, find the next perfect property and protect you and your interests throughout the transaction.

Steve is a fifth generation farmer who was born and raised on a farm in the Willamette Valley. Steve farmed for 32 years growing crops that includes blueberries, mint, row crops, and grass seed. He also has a wide array of knowledge about soils, water rights, property management, ranching and forestry. Steve has served on the South Santiam River Water Board for fifteen years. Steve enjoys working on improving his forested property and spending time at his farm in Eastern Oregon. He looks forward to serving the hard working people of the Willamette Valley and surrounding areas with their real estate needs. He uses his attention to detail and foresight to proactively address every aspect of his client's real estate transactions. With a reputation of hard work, honesty, and protecting his client's interests, Steve is interested in doing everything possible to ensure you are successful.



STEVE HELMS STEVEHELMS@KW.COM 541-979-0118



Home

2.00 Acres


1,344 SqFt

- 2 Bedrooms, 2 Bathrooms
- Built 1985
- Recently Renovated Double Wide
- Soaking Tub
- New Kitchen Appliances
- Laundry Room
- Walk In Pantry
- New Wooden Front and Back Decks



Outbuildings

- 1800 SqFt Machine Shed
 - 3 Bay
 - Gravel Flooring
- 1280 SqFt GP Building
 - Power
 - Concrete Flooring
- 800 SqFt GP Building 2
 - Power
 - Concrete and Dirt Flooring
 - Add On to Above Shop



Maps





KELLERWILLIAMS
KELLERWILLIAMS
KELLERWILLIAMS
KELLERWILLIAMS
KELLERWILLIAMS
KELLERWILLIAMS
KELLERWILLIAMS
KELLERWILLIAMS











KWMID-WILLAMETTE LAND

KELLERWILLIAMS KELLERWILLIAMS

KELLERWILLIAMS

KELLERWILLIAMS

INTERNATIONAL

County Information

List Packet (s) Provided Through County Records





MARION COUNTY PROPERTY PROFILE INFORMATION

Parcel #: 355273

Tax Lot: **092W040001700**Owner: Jgf Land LLC

CoOwner:

Site: 5732 Bear Ln SE Turner OR 97392

Mail: 3483 Buena Vista Rd S

Jefferson OR 97352

Zoning: EFU - Exclusive Farm Use Std Land Use: RSFR - Single Family Residence

Legal:

Twn/Rng/Sec: T:09S R:02W S:04 Q: QQ:

ASSESSMENT & TAX INFORMATION

Market Total: \$114,190.00

Market Land:

Market Impr: \$114,190.00
Assessment Year: 2022
Assessed Total: \$23,080.00

Exemption:

Taxes: **\$276.83**Levy Code: 05595
Levy Rate: 11.9943

SALE & LOAN INFORMATION

Sale Date: 07/19/2023

Sale Amount:

Document #: 47250043 Deed Type: Deed

Loan Amount:
Lender:
Loan Type:
Interest Type:

Title Co: FIDELITY NATIONAL TITLE

PROPERTY CHARACTERISTICS

Year Built: 1985

Eff Year Built:

Bedrooms:

Bathrooms:

of Stories:

Total SqFt: 1,344 SqFt

Floor 1 SqFt: 1,344 SqFt

Floor 2 SqFt:

Basement SqFt:

Lot size: 16.71 Acres (727,748 SqFt)

Garage SqFt:

Garage Type:

AC:

Pool:

Heat Source:

Fireplace:

Bldg Condition:

Neighborhood:

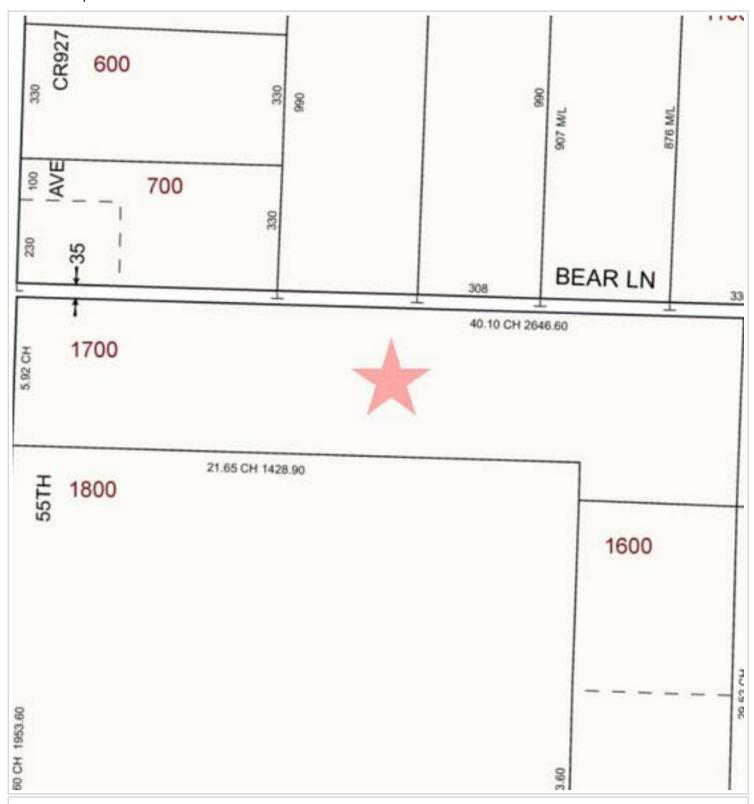
Lot:

Block:

Plat/Subdiv:

School Dist: 5 - Cascade Census: 3005 - 010801

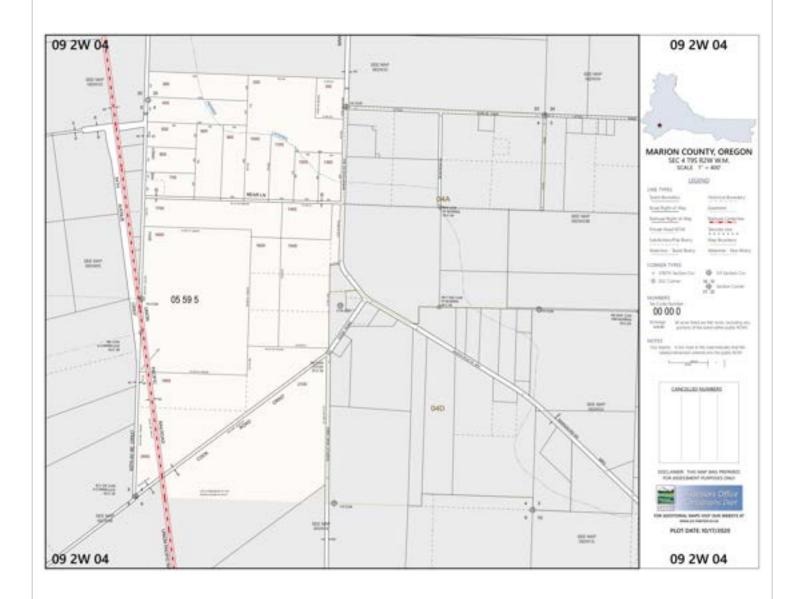
Recreation:





Parcel ID: 355273

Site Address: 5732 Bear Ln SE





Parcel ID: 355273

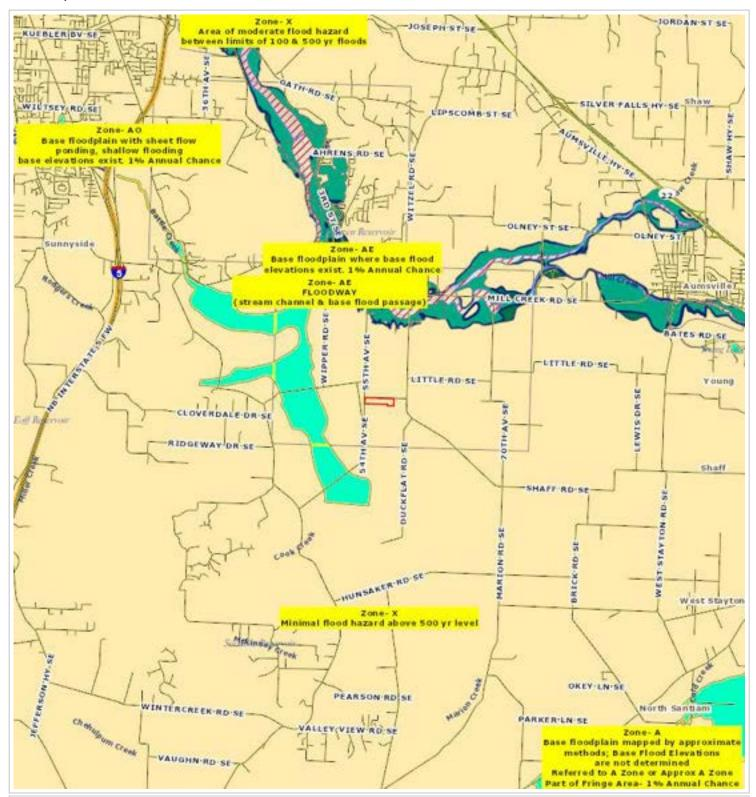
Site Address: 5732 Bear Ln SE





Parcel ID: 355273

Flood Map





Parcel ID: 355273

Property Identification

Account ID:

355273

Tax Account ID:

355273

Tax Roll Type:Manufactured Home

Situs Address:

5732 BEAR LN SE TURNER OR 97392

Map Tax Lot: 092W040001700

Owner:

PLATT'S TURNER FARM LLC 11070 OAK HILL RD INDEPENDENCE, OR 97351 **Manufactured Home Details:**

Home ID: 398082 X Number:

Title Number: AB7SC2612OR

Subtype: P

Other Tax Liability:

Subdivision:

Related Accounts:

535093

Owner History

Grantee Grantor Sales Info Deed Info

No Owner History

Property Details

Property Class: Notes:

RMV Property Class: Exemption (Begin/End):

Deferral (Begin/End):

Levy Code Area:

05595

Zoning:

(Contact Local Jurisdiction)

Land/On-Site Developments Information:

ID Type Acres Sq Ft

No Land Details

Improvements/Structures:

ID	Туре	Stat CLass	Make/Model	Class	Area/Count	Year Built
1	MANF STRCT	456 MANUF STRUCT, CLASS 5, 24' WIDE DOUBLE	BUKHM	5	1344	1985

Value Information (per most recent certified tax roll)

RMV Land Market: \$0 RMV Land Spec. \$0

Assess.:

RMV Structures: \$114,190 RMV Total: \$114,190 AV: \$23,080 SAV: \$0 **Exception RMV:** \$0 **RMV Exemption Value:** \$0 \$0 AV Exemption Value: **Exemption Description:** None M5 Taxable: \$114,190 MAV: \$23,080 MSAV: \$0

Graph shows tax roll Real Market Value and Maximum Assessed Value of this property for past 10 years. For a detailed explanation, please see definition of Assessed Value above (hover over the "i").



Assessment History

Year	Improvements RMV	Land RMV	Special Mkt/Use	Exemptions	Total Assessed Value
2022	\$114,190	\$0	\$0/\$0	None	\$23,080
2021	\$50,490	\$0	\$0/\$0	None	\$22,410
2020	\$45,000	\$0	\$0/\$0	None	\$21,760
2019	\$44,920	\$0	\$0/\$0	None	\$21,130
2018	\$30,150	\$0	\$0/\$0	None	\$20,520

Taxes: Levy, Owed

 Taxes Levied 2022-23:
 \$276.83

 Tax Rate:
 11.9943

 Tax Roll Type:
 MS

 Current Tax Payoff Amount:
 \$0.00

Year	Total Tax Levied	Tax Paid
2022	\$276.83	\$276.83
2021	\$269.94	\$269.94
2020	\$261.89	\$261.89
2019	\$266.22	\$266.22
2018	\$250.37	\$250.37

Tax Payment History

Year	Receipt ID	Tax Paid	Discount	Interest	Amount Paid	Date Paid
2022	3903708	- \$184.55	\$0.00	\$0.00	\$184.55	2/16/2023
2022	3900662	- \$92.28	\$0.00	\$0.00	\$92.28	11/30/2022
2021	3888406	- \$91.16	\$0.00	\$0.05	\$91.21	5/20/2022
2021	3886382	-\$88.80	\$0.00	\$1.18	\$89.98	2/22/2022
2021	3882841	-\$89.98	\$0.00	\$0.00	\$89.98	11/26/2021
2020	3868588	- \$87.29	\$0.00	\$0.00	\$87.29	5/19/2021
2020	3865842	-\$87.30	\$0.00	\$0.00	\$87.30	2/22/2021
2020	3861630	-\$87.30	\$0.00	\$0.00	\$87.30	11/24/2020
2019	20486	- \$88.74	\$0.00	\$0.00	\$88.74	5/21/2020
2019	29461	- \$88.74	\$0.00	\$0.00	\$88.74	2/27/2020
2019	46801	- \$88.74	\$0.00	\$0.00	\$88.74	11/21/2019
2018	165492	-\$250.37	\$0.00	\$16.68	\$267.05	7/1/2019



MARION COUNTY PROPERTY PROFILE INFORMATION

Parcel #: 535093

Tax Lot: 092W040001700

Owner: Gross, Justin

CoOwner: Gross, Sarah

Site: 5732 Bear Ln SE

Turner OR 97392

Mail: 3483 Buena Vista Rd S

Jefferson OR 97352

Zoning: EFU - Exclusive Farm Use

Std Land Use: AMSC - Agricultural Misc

Legal: ACRES 17.59, HOME ID 398082 Twn/Rng/Sec: T:09S R:02W S:04 Q: QQ:



ASSESSMENT & TAX INFORMATION

Market Total: \$220,590.00
Market Land: \$197,120.00
Market Impr: \$23,470.00
Assessment Year: 2022

Assessed Total: \$36,614.00

Exemption:

Taxes: **\$439.15**Levy Code: 05595
Levy Rate: 11.9943

SALE & LOAN INFORMATION

Sale Date: 05/26/2023

Sale Amount:

Document #: 47100204
Deed Type: Deed
Loan Amount:
Lender:

Loan Type: Interest Type: Title Co: PROPERTY CHARACTERISTICS

Year Built: 1970

Eff Year Built:

Bedrooms:

Bathrooms:

of Stories:

Total SqFt: 1,800 SqFt

Floor 1 SqFt: 1,800 SqFt

Floor 2 SqFt:

Basement SqFt:

Lot size: 17.59 Acres (766,220 SqFt)

Garage SqFt:

Garage Type:

AC:

Pool:

Heat Source:

Fireplace:

Bldg Condition:

Neighborhood:

Lot:

Block:

Plat/Subdiv:

School Dist: 5 - Cascade

Census: 3005 - 010801

Recreation:

August 23, 2023

Property Identification

Account ID:

535093

Tax Account ID:

535093

Tax Roll Type:

Real Property

Situs Address:

5732 BEAR LN SE TURNER OR 97392

Map Tax Lot:

092W040001700

Owner:

GROSS, JUSTIN

GROSS, SARAH

3483 BUENA VISTA RD S

JEFFERSON, OR 97352

Manufactured Home Details:

Other Tax Liability:

SPEC - POTENTIAL ADDITIONAL TAX LIABILITY

Subdivision:

Related Accounts:

355273

Owner History

Grantee	Grantor	Sales Info	Deed Info
			5/26/2023 47100204 B&S 535073, 535079, 535080, 535092, 535093, 535112, 535114, 535125, 535127
GROSS, JUSTIN GROSS, SARAH 3483 BUENA VISTA RD S JEFFERSON OR 97352	PLATT'S TURNER FARM LLC 11070 OAK HILL RD INDEPENDENCE OR 97351	2/15/2023 \$2,437,888.00 20 9	2/15/2023 46890129 WD 535073, 535079, 535080, 535092, 535093, 535112, 535114, 535125, 535127
PLATT'S TURNER FARM LLC 11070 OAK HILL RD INDEPENDENCE OR 97351	ENERO LLC PO BOX 263 SUBLIMITY OR 97385	12/18/2015 \$750,000.00 32 5	12/18/2015 37680319 WD 535073, 535079, 535080, 535092, 535093
ENERO LLC PO BOX 263 SUBLIMITY OR 97385			7/21/2014 36220022 B&S 535080, 535093
ETZEL,FRANCIS PO BOX 263 SUBLIMITY OR 97385			9/30/2002 20660015 DECE 529070, 535079, 535080, 535092, 535093, 540213, 540214, 540219, 540222

Grantee	Grantor	Sales Info	Deed Info
FRANCIS E ETZEL LT 50% & DOLORES A ETZEL LT 50% & ETZEL,FRANCIS E & DOLORES A TRE PO BOX 175 INDEPENDENCE OR 97351	ETZEL,FRANCIS E & DOLORES A 19491 FERN RIDGE RD SE STAYTON OR 97383	7/6/1999 00 2	7/6/1999 16150492 WD 535080, 535093
MISSING OWNERSHIP INFORMATION			7/1/1998 07190211 DE 535080, 535093

Property Details

Property Class:

559 **RMV Property Class:**

559

Levy Code Area:

05595 **Zoning**:

(Contact Local Jurisdiction)

Notes:

Exemption (Begin/End): Deferral (Begin/End):

Land/On-Site Developments Information:

ID	Туре	Acres	Sq Ft
0	On Site Development - SA OSD - FAIR		
2	005 Farm Homesite 4BISS FOUR BENCH IRR SPECIAL SOUTH	1	43560
3	005 Farm Use - EFU 4BISS FOUR BENCH IRR SPECIAL SOUTH	16.59	722660

Improvements/Structures:

ID	Туре	Stat CLass	Make/Model	Class	Area/Count	Year Built
1	FARM BLDG	353 Machine Shed (MS)		5	1800	1970
2	FARM BLDG	301 Accessory Improvements & Misc.		0	16	
3	FARM BLDG	351 General Purpose Building (GB)		5	1280	1964
4	FARM BLDG	351 General Purpose Building (GB)		5	800	2003

Value Information (per most recent certified tax roll)

\$0

RMV Land Market:

RMV Land Spec. \$197,120

Assess.:

RMV Structures: \$23,470 RMV Total: \$220,590 AV: \$36,614 SAV: \$61,069 **Exception RMV:** \$0 RMV Exemption Value: \$0 \$0 **AV Exemption Value: Exemption Description:** None M5 Taxable: \$84,539 MAV: \$11,210 MSAV: \$25,404

Graph shows tax roll Real Market Value and Maximum Assessed Value of this property for past 10 years. For a detailed explanation, please see definition of Assessed Value above (hover over the "i").



Assessment History

Year	Improvements RMV	Land RMV	Special Mkt/Use	Exemptions	Total Assessed Value
2022	\$23,470	\$0	\$197,120/\$25,404	None	\$36,614
2021	\$19,200	\$0	\$135,740/\$24,780	None	\$35,670
2020	\$18,770	\$0	\$135,740/\$24,170	None	\$34,750
2019	\$16,700	\$0	\$135,740/\$23,590	None	\$33,870
2018	\$16,970	\$0	\$124,940/\$22,580	None	\$32,570
2017	\$26,600	\$0	\$114,910/\$22,470	None	\$39,560
2016	\$22,460	\$0	\$102,440/\$21,940	None	\$38,540
2015	\$23,640	\$0	\$114,190/\$21,420	None	\$37,540
2014	\$23,030	\$0	\$106,970/\$20,920	None	\$36,580
2013	\$23,190	\$0	\$91,920/\$20,430	None	\$35,640

Taxes: Levy, Owed

 Taxes Levied 2022-23:
 \$439.15

 Tax Rate:
 11.9943

 Tax Roll Type:
 R

 Current Tax Payoff Amount:
 \$0.00

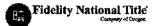
Year	Total Tax Levied	Tax Paid
2022	\$439.15	\$439.15
2021	\$429.69	\$429.69
2020	\$418.22	\$418.22
2019	\$410.69	\$410.69
2018	\$397.41	\$397.41
2017	\$470.99	\$470.99
2016	\$459,24	\$459.24

Tax Payment History

Year	Receipt ID	Tax Paid	Discount	Interest	Amount Paid	Date Paid
2022	3903708	-\$292.76	\$0.00	\$0.00	\$292.76	2/16/2023
2022	3900662	-\$146.39	\$0.00	\$0.00	\$146.39	11/30/2022
2021	3888406	-\$145.11	\$0.00	\$0.08	\$145.19	5/20/2022
2021	3886382	-\$141.35	\$0.00	\$1.88	\$143.23	2/22/2022
2021	3882841	-\$143.23	\$0.00	\$0.00	\$143.23	11/26/2021
2020	3868588	-\$139.40	\$0.00	\$0.00	\$139.40	5/19/2021
2020	3865842	-\$139.41	\$0.00	\$0.00	\$139.41	2/22/2021
2020	3861630	-\$139.41	\$0.00	\$0.00	\$139.41	11/24/2020
2019	20371	-\$136.89	\$0.00	\$0.00	\$136.89	5/21/2020
2019	29465	-\$136.90	\$0.00	\$0.00	\$136.90	2/27/2020
2019	46663	-\$136.90	\$0.00	\$0.00	\$136.90	11/21/2019
2018	168398	-\$132.47	\$0.00	\$0.00	\$132.47	5/20/2019
2018	178503	-\$132.47	\$0.00	\$0.00	\$132.47	2/21/2019
2018	195973	-\$132.47	\$0.00	\$0.00	\$132.47	11/21/2018

Year	Receipt ID	Tax Paid	Discount	Interest	Amount Paid	Date Paid
2017	315946	-\$156.99	\$0.00	\$0.00	\$156.99	5/24/2018
2017	327146	-\$157.00	\$0.00	\$0.00	\$157.00	2/20/2018
2017	344499	-\$157.00	\$0.00	\$0.00	\$157.00	11/21/2017
2016	465396	-\$153.08	\$0.00	\$2.04	\$155.12	5/18/2017
2016	476442	-\$155.09	\$0.00	\$0.08	\$155.17	2/22/2017
2016	490776	-\$151.07	\$0.00	\$2.01	\$153.08	11/22/2016

RECORDING REQUESTED BY:



317 1st Ave. W, Ste 100 Albany, OR 97321

GRANTOR'S NAME:

Platt's Turner Farm LLC, an Oregon limited liability company,

GRANTEE'S NAME:

Justin Gross and Sarah Gross

AFTER RECORDING RETURN TO:

Order No.: 60222201693-TR
Justin Gross and Sarah Gross, as tenants by the entirety
3483 Buena Vista Rd S

Jefferson, OR 97352

SEND TAX STATEMENTS TO:

Justin Gross and Sarah Gross 3483 Buena Vista Rd S Jefferson, OR 97352

5732 Bear Lane SE, Marion, OR 97392

REEL 4689 PAGE 129
MARION COUNTY
BILL BURGESS, COUNTY CLERK
02-15-2023 09:37 am.
Control Number 731159 \$ 106.00
Instrument 2023 00004044

SPACE ABOVE THIS LINE FOR RECORDER'S USE

STATUTORY WARRANTY DEED

Platt's Turner Farm LLC, an Oregon limited liability company, Grantor, conveys and warrants to Justin Gross and Sarah Gross, as tenants by the entirety, Grantee, the following described real property, free and clear of encumbrances except as specifically set forth below, situated in the County of Marion, State of Oregon:

PARCEL 1:

Beginning at the Northeast corner of the South one-half of the Northwest quarter of Section 4, in Township 9 South, Range 2 West of the Willamette Meridian in Marion County, Oregon, and running thence South 12.51 chains; thence West parallel with the North line of the Donation Land Claim of Benj. Vaughn and wife in said Township and Range, a distance of 2.18 chains; thence South 17 chains to a point which is .89 of a chain North from the Northeast corner of the Isaac Cook Donation Land Claim; thence West parallel with the North line of said Vaughn Donation Land Claim, a distance of 10.016 chains; thence North 29.52 chains to the North line of said Donation Land Claim; thence East along the said North line, a distance of 12.196 chains to the place of beginning.

PARCEL 2:

Beginning at a point which is .89 of a chain North and 10.016 chains West parallel with the North line of the Donation Land Claim of Benj. Vaughn and wife, from the Northeast corner of the Isaac Cook Donation Land Claim #39 in Township 9 South, Range 2 West of the Willamette Meridian in Marion County, Oregon; and thence West parallel with the North line of said Vaughn Donation Land Claim, a distance of 6.254 chains; thence North 23.60 chains; thence West parallel with the North line of said Vaughn Donation Land Claim 21.65 chains to the West line of Section 4 in said Township and Range; thence North 5.92 chains to the Northwest corner of the South half of the Northwest quarter of said Section 4; thence East along the North line of said Vaughn Donation Land Claim, 27.904 chains; thence South 29.52 chains to the place of beginning.

PARCEL 3;

Beginning on the West boundary line of Section 4, in Township 9 South, Range 2 West of the Willamette Meridian, in Marion County, Oregon, at point 5.92 chains South of the Northwest a corner of the Donation Land Claim of Benjamin Vaughn and wife and running thence East parallel with the North line of said Claim 21.65 chains; thence South, parallel with the West line of said Claim, 29.60 chains, thence West, parallel with the North line of said Claim 21.65 chains to the West line of said Claim, thence North 29.60 chains to the place of beginning, being situated in the Benjamin Vaughn and wife's Donation Land Claim, and in Section 4, in Township 9 South, Range 2, West of the Willamette Meridian, in Marion County, Oregon.

Save and Except that portion lying within the right of way of the Southern Pacific Railroad Company as the same is now used.

STATUTORY WARRANTY DEED

(continued)

PARCEL 4:

Beginning at a point which is 11.190 chains South 0°04' West 230.11 feet North 80°45' East and 726.00 feet South 9°15' East from the quarter section on the North line of Section 5, in Township 9 South, Range 2 West of the Willamette Meridian in Marion County, Oregon; thence North 80°45' East 660 feet; thence North 9°15' West 726 feet to a point in the center of a County Road; thence North 80°45' East along the center line of said Road 522.00 feet; thence South 9°15' East, 2,400.00 feet, more or less to a point on the South line of a tract of land conveyed to Louis Hennies and wife, by deed recorded November 6, 1945 in Book 332, Page 101, Deed Records, Marion County, Oregon; thence South 74°30' West to a point which is South 9°15' East from the place of beginning; thence North 9°15' West to the place of beginning.

PARCEL 5:

Beginning at the quarter section corner between Sections 32 in Township 8 South, Range 2 West of the Willamette Meridian and Section 5 in Township 9 South, Range 2 West of the Willamette Meridian, in Marion County, Oregon; thence South 0°04' West 11.190 chains to the center of a County Road; thence North 80°45' East 1255.97 feet along the center of said Road; thence North 4°07' West 1238.38 feet; thence South 84°38' West 1154.77 feet to the legal subdivision line running Northerly and Southerly through the center of said Section 32; thence South 0°01' West 590.55 feet to the place of beginning.

SAVE AND EXCEPT that portion of the above described tract lying in the public roads and rights of way.

PARCEL 6:

Beginning in the center of a County Road at a point which is 11.190 chains South 0°04' West and 1255.97 feet North 80°45' East from the quarter section corner between Section 32 in Township 8 South, Range 2 West of the Willamette Meridian in Marion County, Oregon, and Section 5 in Township 9 South, Range 2 West of the Willamette Meridian in Marion County, Oregon; thence North 80°45' East along the center of the said County Road 995.66 feet to the center of the Southern Pacific Railroad right of way as same is located in the said Township and Range; thence North 9°08' West along the center of said railroad right of way, 1173.20 feet; thence South 84°38' West 889.35 feet; thence South 4°07' East 1238.38 feet to the place of beginning.

SAVE AND EXCEPT a 30.0 foot strip off the Easterly side of the above described tract of land, same being a portion of the railroad right of way and not included in the land herein described.

ALSO SAVE AND EXCEPT all that portion conveyed to Marion County, Oregon, by Warranty Deed recorded October 2, 1990 in Reel 803 Page 333, Records for Marion County, Oregon.

THE TRUE AND ACTUAL CONSIDERATION FOR THIS CONVEYANCE IS TWO MILLION FOUR HUNDRED THIRTY-SEVEN THOUSAND EIGHT HUNDRED EIGHTY-EIGHT AND 69/100 DOLLARS (\$2,437,888.69). (See ORS 93.030).

Subject to:

SEE EXHIBIT "A" ATTACHED HERETO AND MADE A PART HEREOF

BEFORE SIGNING OR ACCEPTING THIS INSTRUMENT, THE PERSON TRANSFERRING FEE TITLE SHOULD INQUIRE ABOUT THE PERSON'S RIGHTS, IF ANY, UNDER ORS 195.300, 195.301 AND 195.305 TO 195.336 AND SECTIONS 5 TO 11, CHAPTER 424, OREGON LAWS 2007, SECTIONS 2 TO 9 AND 17, CHAPTER 855, OREGON LAWS 2009, AND SECTIONS 2 TO 7, CHAPTER 8, OREGON LAWS 2010. THIS INSTRUMENT DOES NOT ALLOW USE OF THE PROPERTY DESCRIBED IN THIS INSTRUMENT IN VIOLATION OF APPLICABLE LAND USE LAWS AND REGULATIONS. BEFORE SIGNING OR ACCEPTING THIS INSTRUMENT, THE PERSON ACQUIRING FEE TITLE TO THE PROPERTY SHOULD CHECK WITH THE APPROPRIATE CITY OR COUNTY PLANNING DEPARTMENT TO VERIFY THAT THE UNIT OF LAND BEING TRANSFERRED IS A LAWFULLY ESTABLISHED LOT OR PARCEL, AS DEFINED IN ORS 92.010 OR 215.010, TO VERIFY THE APPROVED USES OF THE LOT OR PARCEL, TO DETERMINE ANY LIMITS ON LAWSUITS AGAINST FARMING OR FOREST PRACTICES, AS DEFINED IN ORS 30.930, AND TO INQUIRE ABOUT THE RIGHTS OF NEIGHBORING PROPERTY OWNERS, IF ANY, UNDER ORS 195.300, 195.301 AND 195.305 TO 195.336 AND SECTIONS 5 TO 11, CHAPTER 424, OREGON LAWS 2007, SECTIONS 2 TO 9 AND 17, CHAPTER 855, OREGON LAWS 2009, AND SECTIONS 2 TO 7, CHAPTER 8, OREGON LAWS 2010.

STATUTORY WARRANTY DEED (continued)

The White So where CF, the undersigned have executed this document on the date(s) set form below.
Dated: 2 23
Platt's Turner Farm LLC, an Oregon limited liability company, BY:
Manager/Member
Marilyn J. Platt Manager/Member
State of
This instrument was acknowledged before me on, 2023 by Jack R. Platt and Marilyn J. Platt as Managers/Members of Platt's Turner Farm LLC, an Oregon limited liability company.
Notary Public - State of Oregon My Commission Expires: OFFICIAL STAMP TARA JUNE RIESTERER NOTARY PUBLIC - OREGON COMMISSION NO. 995431A MY COMMISSION EXPIRES JANUARY 06, 2024

EXHIBIT "A"

Exceptions

Subject to:

The Land has been classified as Farm land, as disclosed by the tax roll. If the Land becomes disgualified, said Land may be subject to additional taxes and/or penalties.

535092, 535079, 535080, 535093, 535073, 535114, 535125, 535112 and 535127

A manufactured home situated on the subject land is classified as personal property, as disclosed by the ownership records of the Building Codes Division. Unless a manufactured home is reclassified from personal to real property, a manufactured housing endorsement (ALTA End. 7-06, 7.1-06 or 7.2-06) is not available until reclassification is completed and an appropriate approval is recorded. NOTE: Depending on circumstances, a manufactured home may be classified as personal property but assessed as real property under ORS 308.875. Affects: Parcel 2

Rights of the public to any portion of the Land lying within the area commonly known as

roads, streets or highways.

Reservation, exception or other severance of minerals, together with the implied or express appurtenant rights to use the surface of the land for the development or extraction of such minerals, contained in or disclosed by instrument.

In favor of: United States of America Reservation of: ditches canals and reservoir Recording Date: November 6, 1945 Recording No.: Volume 332 Page 100

The Company makes no representation as to the present ownership of this interest or its encumbrances.

Easement(s) for the purpose(s) shown below and rights incidental thereto, as granted in a document:

Granted to:

Portland General Electric Company

Purpose:

Electrical lines and telephone lines and appurtenances

Recording Date:

April 1, 1952

Recording No:

Volume 438 Page 329

Affects:

Parcel 4-Exact location not stated

Easement(s) for the purpose(s) shown below and rights incidental thereto, as granted in a document:

Granted to: Pacific Northwest Bell Telephone Company

Purpose: install and maintain electrical and telephone appurtenances

Recording Date: August 21, 1961 Recording No: Volume 548, Page 47

Affects: Parcel 3

Easement(s) for the purpose(s) shown below and rights incidental thereto, as granted in a document:

Granted to:

Pacific Power & Light Company

Purpose: Recording Date: Electric transmission and distribution lines and appurtenances

Recording No:

November 17, 1961 Volume 551 Page 340

Affects:

Parcel 4 and additional property-Exact location not stated

Easement(s) for the purpose(s) shown below and rights incidental thereto, as granted in a document:

Granted to:

Pacific Power & Light Company

Purpose: Recording Date:

Electric transmission and distribution lines and appurtenances

Recording No:

November 17, 1961

Volume 551 Page 354

Parcels 5 and 6 -Exact location not stated

Easement(s) for the purpose(s) shown below and rights incidental thereto, as disclosed in a Warranty deed:

Granted to:

Southern Pacific Company

Purpose: Recording Date: Ditch

February 10, 1966 Volume 612 Page 831

Recording No: Affects:

Parcel 6 and additional property -Exact location not stated

EXHIBIT "A"

Exceptions

Easement(s) for the purpose(s) shown below and rights incidental thereto, as granted in a document;

Granted to: Purpose:

Santiam Water Control District Laterals and conduits for water line

Recording Date:

May 4, 1973 Fee 990072

Recording No: Affects:

Parcel 6-Exact location not stated

Easement(s) for the purpose(s) shown below and rights incidental thereto, as granted in a document:

Granted to:

Santiam Water Control District Laterals and conduits for water line

Purpose: Recording Date:

April 20, 1981

Recording No:

Reel 247 Page 915

Affects:

Parcel 6-Exact location not stated

Easement(s) for the purpose(s) shown below and rights incidental thereto, as granted in a document:

Granted to: Purpose:

Santiam Water Control District Laterals and conduits for water line

Recording Date: Recording No:

April 20, 1981 Reel 247 Page 918

Parcel 5-Exact location not stated

Affects:

Easement Deed by Court Order in Settlement of Landowner Action, including the terms and provisions thereof,

In Favor Of: Qwest Communications Company LLC

Court: United States District Court for the District of Oregon Eugene Division

Case: 6:00-CV-06201-AA Recorded: September 10, 2013 Recording No.: Reel 3542, Page 204 Purpose: Telecommunication Cable System

Affects: As described therein

and Recording Date: January 10, 2014 and Recording No: Reel 3574 Page 405

Covenants, conditions, restrictions and easements but omitting any covenants or restrictions, if any, including but not limited to those based upon race, color, religion, sex, sexual orientation, familial status, marital status, disability, handicap, national origin, ancestry, source of income, gender, gender identity, gender expression, medical condition or genetic information, as set forth in applicable state or federal laws, except to the extent that said covenant or restriction is permitted by applicable law, as set forth in the document

Recording Date: Recording No:

December 18, 2015 Reel 3768 Page 131

Affects: Parcel 4

Covenants, conditions, restrictions and easements but omitting any covenants or restrictions, if any, including but not limited to those based upon race, color, religion, sex, sexual orientation, familial status, marital status. disability, handicap, national origin, ancestry, source of income, gender, gender identity, gender expression, medical condition or genetic information, as set forth in applicable state or federal laws, except to the extent that said covenant or restriction is permitted by applicable law, as set forth in the document

Recording Date: Recording No:

December 18, 2015 Reel 3768 Page 133

Affects: Parcel 4

REEL: 4689 PAGE: 129

February 15, 2023, 09:37 am.

CONTROL #: 731159

State of Oregon County of Marion

I hereby certify that the attached instrument was received and duly recorded by me in Marion County records:

FEE: \$ 106.00

BILL BURGESS COUNTY CLERK

THIS IS NOT AN INVOICE.

Soil Report





KELLERWILLIAMS
KELLERWILLIAMS
KELLERWILLIAMS
KELLERWILLIAMS
KELLERWILLIAMS
KELLERWILLIAMS
KELLERWILLIAMS
KELLERWILLIAMS

Farma Home Forma Home Farma Home Farma Home





| Boundary 1 2.0 ac

SOIL CODE	SOIL DESCRIPTION	ACRES	%	CPI	NCCPI	CAP
Ck	Clackamas gravelly loam	1.37	68.16	0	61	3w
2224A	Courtney gravelly silty clay loam, 0 to 3 percent slopes	0.63	31.34	0	29	4w
TOTALS		2.0(*)	100%	1	50.67	3.32

^(*) Total acres may differ in the second decimal compared to the sum of each acreage soil. This is due to a round error because we only show the acres of each soil with two decimal.



Grazing Cultivation

- (c) climatic limitations (e) susceptibility to erosion
- (s) soil limitations within the rooting zone (w) excess of water

Well





KWMID-WILLAMETTE LAND

KELLERWILLIAMS

KELLERWILLIAMS

INTERNATIONAL

STATE OF OREGON WATER SUPPLY WELL REPORT **MARI 70859**

WELL I.D. LABEL# L 150858

START CARD # 1061379

ORIGINAL LOG #

(as required by ORS 537.545 & 537.765 and OAR 690-205-0210)	6/7/2023	ORIGINAL LOG #	ŧ	
(1) LAND OWNER Owner Well I.D.				
First Name SARAH Last Name GROSS	(9) I (1)	CATION OF WELL (legal	description)	
Company JUSTIN GROSS		MARION Twp 9.00 S	=	E/W/W/N
Address 3483 BUENA VISTA RD S		SW 1/4 of the NW		L/ VV VV IV
City JEFFERSON State OR Zip 97352	= Tow Mon		Lot	
(2) TYPE OF WORK New Well Deepening Conversi	ion Lat Map	° ' " or 44 820728	Eot 57 DV	AS or DD
Alteration (complete 2a & 10) Abandonment(comp	lete 5a) Long	° ' ' or 44.820728 ° ' ' or -122.9428	1651 DW	4S or DD
(2a) PRE-ALTERATION Dia + From To Gauge Stl Plstc Wld Thrd		Street address of well	Vearest address	15 01 DD
Casing:		EAR LN SE, TURNER, OR 37392		
Material From To Amt sacks/lbs		,,,		
Seal:				
(3) DRILL METHOD	(10) ST	TATIC WATER LEVEL		
Rotary Air Rotary Mud Cable Auger Cable Mud	Evic	ting Well / Pre-Alteration	te SWL(psi) + SW	L(ft)
Reverse Rotary Other		ppleted Well 5/30/202		14
(4) PROPOSED USE		Flowing Artesian?	Dry Hole?	14
Industrial/ Commercial Livestock Dewatering	WATED	_	water was first found 15.00	
Thermal Injection Other				
	SWL I	Date From To E	St Flow SWL(psi) + SW	VL(ft)
(5) BORE HOLE CONSTRUCTION Special Standard (Atta	(ch copy) 5/30/2	023 14 70	25	14
Depth of Completed Well 80.00 ft.	5/30/2	.023 70 80	40	14
BORE HOLE SEAL Dia From To Material From To Amt	sacks/			
Dia From To Material From To Amt 10 0 20 Bentonite Chips 0 7 7	lbs S			
6 20 80 Calculated 5				
Cement with 5% Benton 7 20 5	S	ELL LOC		
Calculated5	(11) WI	ELL LOG Ground Elevat	ion	
How was seal placed: Method A B XC D	E	Material	From To	0
X Other POURED AND PROBED	Topsoil		0	1
Backfill placed from ft. to ft. Material	Clay Bro			5
Filter pack from ft. to ft. Material Size	I	Clay Brown w/sand and gravel Clay Sandy w/ gravel Soft		45 55
Explosives used: Yes Type Amount		Crs w/ Cobbles and Sand Grey		80
(5a) ABANDONMENT USING UNHYDRATED BENTONITE				
Proposed Amount Actual Amount				
(6) CASING/LINER				
Casing Liner Dia + From To Gauge Stl Plstc Wlo	d Thrd			
 6 X 1 79 .250 X 				
Shoe Inside Outside Other Location of shoe(s) 79				
Temp casing \mathbf{X} Yes Dia $\underline{10}$ From $+\mathbf{X}$ $\underline{0.5}$ To $\underline{20}$				
(7) PERFORATIONS/SCREENS				
Perforations Method holte perforator		4 15/00/0000 G	1 . 1 5/00/0000	
Screens Type Material Perf/ Casing/ Screen Scrn/slot Slot # of	Tele/ Date St	carted 5/30/2023 Cor	npleted <u>5/30/2023</u>	
		led) Water Well Constructor Cert	ification	
Perf Casing 6 69 79 .25 1.25 150	I certify	that the work I performed on the		
		ment of this well is in complian		
		tion standards. Materials used and of my knowledge and belief.	information reported above a	are true to
		•	Data signiagas	
(O) VICE I DECORD NO. 1 4 4 4 4 4 4 4 4 4 4 4 4 4 4 4 4 4 4	Electise	2090	Date <u>5/31/2023</u>	
(8) WELL TESTS: Minimum testing time is 1 hour	Signed	JACK BOLLER (E-filed)		
Pump Bailer • Air Flowing Artes				
Yield gal/min Drawdown Drill stem/Pump depth Duration (hr)	─ ` `) Water Well Constructor Certific		
40 70 1		responsibility for the construction,		
		formed on this well during the const ed during this time is in complia		
T. OF I -hl V. D		tion standards. This report is true to		
Temperature 54 °F Lab analysis Yes By Yes Ry Water analysis Vac (describe below) TDS amount 61		•	•	
	ppm License I	1394	Date <u>6/7/2023</u>	
	Signed	EUGENE MACK (E-filed)		
	Contact 1	Info (optional) Mack Drilling Comp	any Inc.	

MARI 70859

6/7/2023

Map of Hole

STATE OF OREGON WELL LOCATION MAP

This map is supplemental to the WATER SUPPLY WELL REPORT

Oregon Water Resources Department

725 Summer St NE, Salem OR 97301 (503)986-0900



LOCATION OF WELL Well I

Latitude: 44.82072857 Datum: WGS84 Longitude: -122.94281651

Township/Range/Section/Quarter-Quarter Section:

WM9.00S2.00W4SWNW

Address of Well:

5732 BEAR LN SE, TURNER, OR 37392

Well Label: 150858

Printed: June 6, 2023

DISCLAIMER: This map is intended to represent the approximate location the well. It is not intended to be construed as survey accurate in any manner.

Provided by well constructor

